

# AGENDA

## VILLAGE OF OAK PARK SPECIAL TRANSPORTATION COMMISSION MEETING WEDNESDAY, NOVEMBER 29, 2023 – 7:00PM COUNCIL CHAMBERS – VILLAGE HALL

- 1) Call to Order / Roll Call
- 2) Agenda Approval
- 3) Approval of the Draft Transportation Commission Meeting Minutes
  - 3.1) October 10, 2023 Draft Transportation Commission Meeting Minutes
- 4) Non-Agenda Public Comment up to 15 minutes

Public statements of up to three minutes may be made in person or writing. Written comments will be read into the record at the meeting. To comment, email a request to <u>transportation@oakpark.us</u>, indicating an intent to speak at the meeting or including a statement to be read into the record. Requests must be received no later than 90 minutes prior to the start of the meeting. Written comments also may be placed in the Oak Park Payment Drop Box across from the south entrance to Village Hall, 123 Madison St., no later than the day prior to the meeting.

- 5) New Business
  - a) Petition to Install a Traffic Calming Device at the Intersection of Berkshire St and Fair Oaks Ave
  - b) Racial Equity Assessment Activity for Transportation Commission
- 6) Old Business
  - a) Draft 2024 Transportation Commission Work Plan (continuation from the September 12, 2023 and October 10, 2023 Transportation Commission meetings)
- 7) Adjourn

### DRAFT Meeting Minutes Transportation Commission Tuesday, October 10, 2023 – 7:00 PM Room 101 - Village Hall

#### 1. Call to Order

Due to Chair Burke being absent, Commission Holzberg nominated Commissioner Johnston-Allen to be Chair Pro-Tem for tonight's meeting, which was seconded by Commissioner Eskin. The motion was approved by a roll call vote as follows:

Ayes: Commissioners Eskin, Holzberg, and Nudelman,

Nays: None

Abstain: Commissioner Johnston-Ahlen

The motion passed unanimously.

Chair Pro-Tem Johnston-Allen called the meeting to order at 7:07 PM.

#### Roll Call

Present: Jack Eskin, Jenna Holzberg, Julie Johnston-Ahlen, Jason Nudelman

Absent: Ron Burke and Jason Jenkins

Staff: Staff Liaison Jill Juliano, Village Engineer Bill McKenna, Delia Tamas – Parking Services Supervisor, Takeshi Thompson – Parking Restrictions Coordinator, and Steve Pautsch - Village consultant from Civiltech Engineering.

#### 2. Agenda Approval

It was requested to modify the agenda to move item 5B before item 5A under New Business. Commissioner Eskin made a motion to approve the agenda as modified. It was seconded by Commissioner Nudelman. The motion was approved by a unanimous voice vote.

3. Approval of the Draft Transportation Commission Meeting Minutes

Commissioner Eskin made a motion to approve the September 12, 2023 Meeting Minutes. It was seconded by Commissioner Nudelman. The motion was approved by a unanimous voice vote.

### 4. Non-Agenda Public Comment

Felicia Blanks of the 900 block of South Taylor spoke their public comment regarding ongoing issues with overnight parking and the lack of consistent parking enforcement. They expressed their frustration with cars allowed to park every single (non-permitted cars) without being ticketed from Parking Enforcement.

There was some discussion regarding more involvement from Parking Enforcement for the parking issue in this area.

### 5. New Business

5b) Petition for Overnight On-Street Permit Parking for the 600 Block of Randolph St

Parking Restrictions Coordinator, Takeshi Thompson, gave an overview of this item.

Following the presentation, the Commission asked questions. Below is a summary of the questions and staff responses.

Q: How many units are at Randolph Crossing. A: A total of 12.

Q: How many spaces are currently covered in that area. A: Eight, it would be 14 spaces servicing 12 units.

David Bernat asked if the church on that block had issues with this request. Takeshi Thompson responded the church took issue with a previous proposal in 2022 for overnight parking on the southside of Randolph from East Ave to Wesley, and had suggested to move it to the northside, which is what this proposal is for.

Commissioner Eskin made a motion to recommend the Petition for Overnight On-Street Permit Parking for the 600 Block of Randolph Street. It was seconded by Commissioner Nudelman. The motion was approved by a roll call vote as follows:

Ayes: Commissioners Eskin, Holzberg, Nudelman, and Chair Pro-Tem Johnston-Ahlen.

Nays: None

The motion passed unanimously 4 to 0

5a) Petition to Install a Traffic Calming Device on the 1100 Block of S Grove Ave

Steve Pautsch of Civiltech Engineering gave an overview presentation of this petition.

Rita Anderson, spoke her public comment requesting signage to prohibit residents from going thru the alley. Cars use the alley to use faster routes due to the traffic on Oak Park Ave. She recommends that we put in a one-way sign and for a barricade be put in at the south end of the alley until a more permanent solution can be developed.

Bob Walicki, voiced his concerns regarding the traffic on Garfield and Harvard during child drop off. His concerns are with rush hour, parking and people speeding. Children are supposed to get dropped off on Harvard and Oak Park Ave and residents are stopping on Harvard and Grove causing unsafe intersections.

David Bernat from the 1100 S. Grove block requests street barricades on Fillmore and Kenilworth due to unsafe roadways.

Staff Liaison, Jill Juliano, responded to the concerns regarding the traffic due to drop off. She reports the Village would need to communicate with to the school and come up with a new safety plan since there have been changes to the original safety plan. She suggested using temporary speed humps in the alley, although it comes with some challenges regarding equipment.

Village Engineer Bill Mckenna recommended the Village engage in discussions with principals from Abraham Lincoln Elementary School regarding the traffic safety concerns and changing directions as it is a bigger discussion which would require signage. An immediate solution would be to install the speed bump in the alley as a temporary solution.

Commissioner Johnston-Ahlen made a motion to approve staff's recommendation to install a second do not enter sign on the north west corner of Fillmore and Grove, to gather an assessment of data collection of alleyways to be included and brought back to the commission for review, and staff is to continue discussion with Lincoln School regarding their safety plan and the traffic flow during pick up and drop off. It was seconded by commissioner Nudelman. The motion was approved by a roll call vote as follows: Ayes: Commissioners Holzberg, Nudelman, Eskin, and Chair Pro-Tem Johnston-Ahlen

Nays: None

The motion passed unanimously 4 to 0

#### 6..0ld Business

6a) DRAFT 2024 TRANSPORTATION COMMISSION WORK PLAN (CONTINUATION FROM THE SEPTEMBER 12, 2023 TRANSPORTATION COMMISSION MEETING)

Staff Liaison Jill Juliano has given an overview of the commission's draft 2024 work plan.

Following the overview, the commission asked questions. Below is a summary of the questions and staff responses.

Q: Would Ridgeland need a protective bike lane barrier and how many different types of bike lanes are there and how they are incorporated? How do we create this space and flexibility for residents? A: There are many different ways to incorporate the bike lanes and there needs to be conversations with IDOT as they currently own that roadway.

Q: During snow removal season does the Village have capacity to plow the bike lanes? A: We need to look at the infrastructure of the lanes and possibly use smaller machines to clean the area.

Q: Does the village maintain a comprehensive parking plan or policy? A: Staff will ask parking for background information regarding parking policies and fees to provide the commission a more comprehensive view of the parking situation.

There was further discussion on working with developers and the Zoning Commission to identify options to encourage residents to not solicit for on street parking.

Q: What is involved with the Oak Park Bike Plan and Neighborhood Greenway System study. A: A consultant would be brought on to lead the effort to update the bike plan. There would be some initial planning and public engagement prior to the commission being involved closer to the final draft stage.

Q: Is there a waitlist for parking permits? Is there a parking ban for residential buildings and are there concerns for parking in the neighborhood if there is no

parking in the area? A: Staff can reach out to the permit's division and the commission for information.

Staff Liaison Jill Juliano gave a brief overview of petitions going into the queue from 2022-2023 that will be going in front of the commission for traffic calming petitions. The Commission has made recommendations on 11 petitions since May of 2022, there are 6 petitions taken off due to the organizers decision to move forward with speed humps, there are 14 remaining petitions to be worked through with many going forward in groups based on their locations.

Staff Liaison Jill Juliano reminded the commission that the Citizen Involvement Commission (CIC) is planning a volunteer appreciation event on the same night as the next Transportation Commission meeting – Jill will send out potential alternative meeting dates so this commission can attend the appreciation event.

Staff Liaison Jill Juliano also mentioned the UIC Great Cities Institute team is conducting a Racial Equity Needs Assessment for the Village would like to add some time to the next meeting in November. There was no further discussion on these items.

#### 7) Adjourn

With no further business, Commissioner Jenna Holzberg made a motion to adjourn the meeting. It was seconded by Commissioner Nudelman. The motion was approved by a unanimous voice vote.

The meeting was adjourned at 9:18 PM.

Submitted by, Anita Bahena Administrative Assistant

# Village Of Oak Park

# Transportation Commission Agenda Item

Item Title: Petitions to Implement a Traffic Calming Measure at the intersection of Berkshire Street and Fair Oaks Avenue	
Review Date: November 29, 2023	
Prepared By: <u>Steven Pautsch, Civiltech Engineering, Inc.</u>	
Abstract:	
On April, 16 2021 the Village of Oak Park received a petition to implement a traffic calming measure at the intersection of Berkshire Street and Fair Oaks Avenue. The residents expresse concern regarding sight distance and safety issues at the intersection given that there are no stop controls on the north-south Fair Oaks Avenue approaches. This petition was evaluated ar scores were determined to be sufficient to proceed to the Transportation Commission.	
Turning movement counts were conducted on September 20 <sup>th</sup> , 2023 (Wednesday) using a Miovision Scout video camera system at the intersections of Berkshire Street and Fair Oaks Avenue. Counts were conducted from 7-9 A.M. and 2-6 P.M. The traffic data was collected on weekday with typical traffic patterns and while school was in session. Weather during the count was conducive to bicycle and pedestrian activity as it was dry with a high temperature near 80 degrees.	
Mid-block speed and volume data was also collected on the four legs of the intersection over a 48-hour period using radar counters. One component of this data is Average Daily Traffic (ADT). With a volume of 1,250 vehicles per day, Berkshire Street volume is typical of Oak Park streets. The volume on Fair Oaks Avenue is around 550 vehicles per day which is somewhat less than those on typical Oak Park Street, which range between 800 and 1,200 vehicles per day. A review of the Berkshire Street speed data shows a greater than 75% compliance rate with the 25 mph speed limit and that more than 95% of the vehicles are traveling less than 5 mph over the speed limit. This suggests that majority of the vehicles on Berkshire Street are operating close to the speed limit. Speeds on Fair Oaks are slightly higher with 29% and 30% vehicles exceeding the 25 mph limit on the north leg northbound and southbound respectively while 40% northbound and 37% southbound vehicles are exceeding the 25 mph limit on the south leg.	
Five years of crash data (2018 through 2022) was reviewed to determine whether there are any apparent safety trends. This data shows that there were no reported crashes at the intersection of Berkshire Street and Fair Oaks Avenue during the five-year period.	-

The Traffic Calming Toolbox, which highlights different calming measures, was used to evaluate suitable treatments for the Berkshire Street and Fair Oaks Avenue intersection. At tonight's meeting, Civiltech Engineering, Inc. will present the collected traffic data along with potential traffic calming treatments, and public testimony will be taken. The Transportation Commission may concur with Civiltech's recommendation or make a different recommendation.

#### Recommendation(s):

Civiltech and Village Staff are recommending the following measures:

- In order to follow the Village code, the spruce tree branches on private property at the northeast corner of the intersection should be trimmed to a height of no less than seven feet from the ground to improve visibility of cross street traffic. This will help enhance daylighting at the intersection, improving sight lines for drivers, cyclists, and pedestrians.
- Install two-direction large arrow sign (W1-7) at the north side of Berkshire Street.

Supporting Documentation Is Attached

Letter of Explanation

Dear Village of Oak Park,

We are writing to request that you convert the current 2-way stop to a 4-way stop at the intersection of Berkshire and Fair Oaks as a traffic calming measure. Currently, there is a 2-way stop in the east-west direction while north-south traffic is unrestricted. We are very concerned about safety even with less traffic during the pandemic. We have witnessed numerous near crashes between cars and also near accidents with pedestrians. Those of us that live at the corner and have been home during the pandemic have observed this multiple times per week.

Given the configuration of the intersection, cars coming West on Berkshire often cannot see cars coming down Fair Oaks from the North which do not have a stop. Our neighbor Craig Endicott has cut his tree at the bottom to help with visibility, but it is not enough to make the intersection safe.

Additionally, many kids walking to Taylor park as well as to Hatch and St Giles cross this intersection going in the East/West direction and a stop sign would facilitate safe crossing as cars often travel at high speeds through this intersection.

Thank you for your time and consideration. Of note, none of our neighbors declined to sign this petition and of those we connected with, everyone agreed that this is necessary for safety.

Thank you for your time and consideration of our request.

Sincerely,

The Homeowners of Fair Oaks, Berkshire, East and Elmwood

**Petition Redacted** 

1000 BIOCK Fair Oaks

2. 3. 4. 5. 6. 7. 8. 9

11 12.



#### PETITION FOR TRAFFIC CALMING MEASURES

We, the undersigned, respectfully petition the Transportation Commission to recommend to the Oak Park Board of Trustees that traffic calming measures be implemented:

	on the block of or
	at the intersection of <u>FAILOAKS AVE</u> and <u>BEVKISHIVE</u> St. in the Village of Oak Park.
	Traffic problems to be remedied by the use of traffic calming measures include:
	• Excessive vehicle crashes (Near)
	Excessive vehicle speeds     (rank these in order of importance with 1
	Excessive vehicle volumes     being most problematic and 5 being least
	Pedestrian/Bicyclist safety issues problematic)
	· Other Configuration
	= This petition is being circulated by: (signature, address, telephone number, and email)
	Only one signature per property is required.
	Signature Address Phone number Email
1. 2.	* durchiel Reserved rook
3.	Tur pEuchson
4.	Katen Noltz
5.	Frank Verdagy
6.	Dany Stuls, 145
7.	1. Mucht
8.	Autor Apatrica
9/	17 Jon althout buli

This petition should be signed by residents representing at least 51% of the street frontage where the traffic calming measures are being requested. Also, ATTACH A LETTER EXPLAINING WHY THIS PETITION IS BEING SUBMITTED.

**Return to:** The Transportation Commission, Attention: Jill Juliano, The Village of Oak Park, Public Works Center, 201 South Boulevard, Oak Park, IL 60302.

The Transportation Commission is an advisory body to the Village Board of Trustees and meets on the fourth Monday of each month at 7:00 p.m. in Village Hall to discuss matters relating to parking and traffic. Upon receipt of your completed signed petition, the circulator will be advised as to when the Commission will meet to review this petition. The Transportation Commission's public website is:

www.oak-park.us/your-government/citizen-commissions/transportation-commission

#### **PETITION FOR TRAFFIC CALMING MEASURES**

Date: 4/16/21 We, the undersigned, respectfully petition the Transportation Commission to recommend to the

Oak Park Board of T		_				
on the	block of				0	or
on the at the intersection of in the Village of Oak	Fair Daks Park.	SAVE	and <u>B</u>	erKsh	ive st	
Traffic problems	to be remedied by t	he use of traff	c calming measu	ures include:		
	hicle crashes	4				
Excessive ve	hicle speeds	2	( rank these	e in order of im	portance wit	h 1
Excessive ve	hicle volumes	5		st problematic		
Pedestrian/Bi	icyclist safety issues	s <u>\</u>	problemat			
Other _ ( OY	figuration	3				
	-intersee	tion			omail)	
★ = This petition is b	neing circulated by:	(Signature ad	dress telephone	number and		
* = This petition is a Only one signature p			dress, telephone	e number, and	email)	
Only one signature p	er property is requir	red.				
Only one signature p Signature	er property is requir					imail
Only one signature p	er property is requir	red.				mail
Only one signature p Signature	er property is requir	red.				imail
Only one signature p Signature	er property is requir	red.				imail
Only one signature p Signature	er property is requir	red.				mail
Only one signature p Signature	er property is requir	red.				imail
Only one signature p Signature	er property is requir	red.				mail
Only one signature p Signature 5 HOYA Chulfa HOYA Chuffa HOYA Chulfa HOYA Chuf	per property is requir	red.	Phone n	umber		imail
Only one signature p Signature	per property is requir	red.	Phone n	umber		mail
Only one signature p Signature 5 HOYA Chulfa HOYA Chuffa HOYA Chulfa HOYA Chuf	per property is required and the set of the	red.	Phone n	umber	)	
Only one signature p Signature 5 HOYA Phyly HA Phyly HA Arth HA Arth H	per property is requir	red. s	Phone n	umber	)	
Only one signature p Signature 5 HOYA Chulf HA AMA HING	per property is requir	red. s	Phone n	umber	)	
Only one signature p Signature 5 HOYA Phyly HA Phyly HA Arth HA Arth H	per property is requir	red.	Phone n	umber	)	

This petition should be signed by residents representing at least 51% of the street frontage where the traffic calming measures are being requested. Also, ATTACH A LETTER EXPLAINING WHY THIS PETITION IS BEING SUBMITTED.

Return to: The Transportation Commission, Attention: Jill Juliano, The Village of Oak Park, Public Works Center, 201 South Boulevard, Oak Park, IL 60302.

The Transportation Commission is an advisory body to the Village Board of Trustees and meets on the fourth Monday of each month at 7:00 p.m. in Village Hall to discuss matters relating to parking and traffic. Upon receipt of your completed signed petition, the circulator will be advised as to when the Commission will meet to review this petition. The Transportation Commission's public website is:

www.oak-park.us/your-government/citizen-commissions/transportation-commission

#### PETITION FOR TRAFFIC CALMING MEASURES

We, the undersigned, respectfully petition the Transportation Commission to recommend to the Oak Park Board of Trustees that traffic calming measures be implemented:

on the		
<ul> <li>Excessive vehicle crashes <u>4</u></li> <li>Excessive vehicle speeds <u>5</u> (rank these in order of importance with 1</li> <li>Excessive vehicle volumes <u>5</u> being most problematic and 5 being least</li> <li>Pedestrian/Bicyclist safety issues <u>1</u> problematic)</li> <li>Other <u>Configuration</u> <u>3</u></li> <li>* = This petition is being circulated by: (signature, address, telephone number, and email)</li> <li>Only one signature per property is required.</li> <li>Signature <u>Address</u> <u>Phone number</u> <u>Email</u></li> <li>* <u>Address</u> <u>Ad</u></li></ul>	at the intersection of <u>fair Oaks Ave</u> and <u>BerkShive St</u> in the Village of Oak Park.	
<ul> <li>Excessive vehicle speeds</li> <li>Excessive vehicle volumes</li> <li>Excessive vehicle volumes</li> <li>Dedestrian/Bicyclist safety issues</li> <li>Pedestrian/Bicyclist safety issues</li> <li>Other Configuration</li> <li>Other Configuration</li> <li>Wether Section</li> <li>Signature per property is required.</li> </ul> Signature <ul> <li>Address</li> <li>Phone number</li> <li>Email</li> </ul> * # This better in the section of the sec	Traffic problems to be remedied by the use of traffic calming measures include:	
<ul> <li>Excessive vehicle volumes <u>5</u> being most problematic and 5 being least</li> <li>Pedestrian/Bicyclist safety issues <u>1</u> problematic)</li> <li>Other <u>Configuration</u> <u>3</u></li> <li>This petition is being circulated by: (signature, address, telephone number, and email)</li> <li>Only one signature per property is required.</li> <li>Signature   Address   Phone number   Email</li> <li>* <u>Andreas</u>   <u>Phone number   Email</u></li> <li>* <u>Andreas</u>   <u>Address</u>   <u>Addre</u></li></ul>	Excessive vehicle crashes	
<ul> <li>Pedestrian/Bicyclist safety issues problematic)</li> <li>Other Configuration</li></ul>	Excessive vehicle speeds     (rank these in order of importance with 1	
Other Configuration 3     * = This petition is being circulated by: (signature, address, telephone number, and email) Only one signature per property is required.     Signature   Address   Phone number   Email      # Email      # Email      # Email      # # # # # # # # # # # # # # # # #	Excessive vehicle volumes  being most problematic and 5 being least	
* = This petition is being circulated by: (signature, address, telephone number, and email) Only one signature per property is required.          Signature       Address       Phone number       Email         *       Address       Phone number       Email	Pedestrian/Bicyclist safety issues problematic)	
Only one signature per property is required. Signature   Address   Phone number   Email * Con Dan Hin Gath Hit Gath Math Shan Augustan Augu	· Other Configuration 3	
Signature Address Phone number Email * Email * Email * Address Phone number Email * Email * Address Phone number Email	First petition is being circulated by: (signature, address, telephone number, and email)	
* En pan Hin Gatty VIA- John Molly Snow Drephele Durke Sop Davidy Seman	Only one signature per property is required.	
Kin Gath VIA- OFM Molly Show Jue Rell Our Re Solo Daving Seman	Signature Address Phone number Email	
Kiszonlahanis	Hin Gotti MALOTA Molly Show Drepell Olice & p Drothy seman Losi Sigen	
1 betw		

1.
 2.
 3.
 4.
 5.
 6.
 7.
 8.
 9.
 10.
 11.

12. Julanne Calo

This petition should be signed by residents representing at least 51% of the street frontage where the traffic calming measures are being requested. Also, <u>ATTACH A LETTER EXPLAINING</u> WHY THIS PETITION IS BEING SUBMITTED.

<u>Return to</u>: The Transportation Commission, Attention: Jill Juliano, The Village of Oak Park, Public Works Center, 201 South Boulevard, Oak Park, IL 60302.

The Transportation Commission is an advisory body to the Village Board of Trustees and meets on the fourth Monday of each month at 7:00 p.m. in Village Hall to discuss matters relating to parking and traffic. Upon receipt of your completed signed petition, the circulator will be advised as to when the Commission will meet to review this petition. The Transportation Commission's public website is:

www.oak-park.us/your-government/citizen-commissions/transportation-commission

Date: 4116/21

erksnire Block - complete

#### PETITION FOR TRAFFIC CALMING MEASURES

Date: 4110121

We, the undersigned, respectfully petition the Transportation Commission to recommend to the Oak Park Board of Trustees that traffic calming measures be implemented:

on the blo	ck of	or	
at the intersection of <u>FAIV</u>	DAKSAVE	and BERKShive St	_
in the Village of Oak Park.			
Traffic problems to be remedie		calming measures include:	
Excessive vehicle crashes	(near)		
Excessive vehicle speeds		( rank these in order of importance with 1	I
<ul> <li>Excessive vehicle volumes</li> </ul>		being most problematic and 5 being lea	st
<ul> <li>Pedestrian/Bicyclist safety</li> </ul>		problematic)	
· Other Configuration	10F 5		
# = This petition is being circulate	d by: (signature, add	ress, telephone number, and email)	
Only one signature per property is	required.		
Signature   7 A	ddress	Phone number   Ema	ail
1. * Invertig JE Bu-			
2. Chang Endicatt			
3. Manly Duni			
4. GA WWW			
5. Jodi Roque			
6. JAMES CAPARE			
7		1 - 64 - 64 - 64 - 64 - 64 - 64 - 64 - 6	
8			
9. * Doug & Linda			
10			
11 Windflack			
12			

This petition should be signed by residents representing at least 51% of the street frontage where the traffic calming measures are being requested. Also, ATTACH A LETTER EXPLAINING WHY THIS PETITION IS BEING SUBMITTED.

Return to: The Transportation Commission, Attention: Jill Juliano, The Village of Oak Park, Public Works Center, 201 South Boulevard, Oak Park, IL 60302.

The Transportation Commission is an advisory body to the Village Board of Trustees and meets on the fourth Monday of each month at 7:00 p.m. in Village Hall to discuss matters relating to parking and traffic. Upon receipt of your completed signed petition, the circulator will be advised as to when the Commission will meet to review this petition. The Transportation Commission's public website is:

www.oak-park.us/your-government/citizen-commissions/transportation-commission

# 900 BIOCK Fair Oaks


## PETITION FOR TRAFFIC CALMING MEASURES Date: 4110121

We, the undersigned, respectfully petition the Transportation Commission to recommend to the Oak Park Board of Trustees that traffic calming measures be implemented:

on the bloc	k of		or
at the intersection of <u>FAIV</u> ( in the Village of Oak Park.	Jaks Ave	and <u>BerkShive</u>	St
<ul> <li>Traffic problems to be remedied</li> <li>Excessive vehicle crashes</li> </ul>		alming measures include:	
<ul> <li>Excessive vehicle speeds</li> </ul>		( rank these in order of importa	ance with 1
Excessive vehicle volumes	5	being most problematic and	5 being least
<ul> <li>Pedestrian/Bicyclist safety is</li> </ul>	sues	problematic)	
· Other Configurat	VA-3		

\* = This petition is being circulated by: (signature, address, telephone number, and email)

Only one signature per property is required.



This petition should be signed by residents representing at least 51% of the street frontage where the traffic calming measures are being requested. Also, <u>ATTACH A LETTER EXPLAINING</u> WHY THIS PETITION IS BEING SUBMITTED.

<u>Return to</u>: The Transportation Commission, Attention: Jill Juliano, The Village of Oak Park, Public Works Center, 201 South Boulevard, Oak Park, IL 60302.

The Transportation Commission is an advisory body to the Village Board of Trustees and meets on the fourth Monday of each month at 7:00 p.m. in Village Hall to discuss matters relating to parking and traffic. Upon receipt of your completed signed petition, the circulator will be advised as to when the Commission will meet to review this petition. The Transportation Commission's public website is:

www.oak-park.us/your-government/citizen-commissions/transportation-commission

**Public Testimony** 

From:	Bianca Verheecke
To:	Transportation
Subject:	11/29/23 Meeting Comment - Fair Oaks Ave and Berkshire St Traffic Calming
Date:	Monday, November 6, 2023 3:05:36 PM

#### To Whom It May Concern,

I would like to provide a comment regarding the essential traffic calming measures required on Fair Oaks Avenue and Berkshire Street. I reside at the intersection of Fair Oaks and Berkshire, and I have been deeply concerned by the numerous close calls between vehicles and pedestrians that I've personally witnessed.

As a parent to a young child and a neighbor to many children and families, I am asking that the intersection go from having a 2-way stop sign to a 4-way stop sign. This measure is crucial for the safety of both children and adults residing on our block, as well as those passing through the intersection by foot or car.

The intersection's awkward angle impairs visibility, creating safety risks for pedestrians who cross in front of oncoming traffic. Some drivers, unaware of the 2-way stop, make unsafe assumptions and begin proceeding through the intersection, nearly causing accidents. We have seen a large number of near-accidents and it feels like it is only a matter of time before someone is seriously injured.

A major consideration is that this intersection lies on a route to Hatch Elementary School, and the students walking down Berkshire to school are at risk because there is no stop sign on Fair Oaks. Making this intersection a 4-way stop is pertinent to the safety of those students.

Thank you for taking our request into account, and I trust that your decision will be in the best interests of all parties involved.

Best, Bianca Verheecke

From:	Dana Stotts
То:	Transportation
Subject:	Comments on Petition for traffic calming measure at Fair Oaks and Berkshire
Date:	Monday, November 6, 2023 7:12:23 PM

#### Hello-

My name is Dana Stotts and I live at Fair Oaks Ave. I am not able to attend the live hearing on 11/29, so submitting my response in writing. Please confirm receipt.

I've lived there since 2019 and drive through this intersection several times a week. Over the last 4+ years, I have had numerous close calls with cars not realizing that it is NOT a 4-way stop. I am 100% supportive of any measures to address this dangerous intersection, with the ideal solution being a 4-way stop. Not only would this alleviate many of the near-misses, it would also slow down north/south traffic on Fair Oaks. As a parent of 2 kids on the street, plus all the other kids on Fair Oaks, slower traffic in the 1000 block would also be a welcome change.

Thank you for your consideration.

Dana Stotts	_
M:	
Email:	

From:	Kris Boulahanis
To:	Transportation
Cc:	Jodi Roque; Krissy
Subject:	Traffic Calming Measure - Fair Oaks & Berkshire
Date:	Monday, November 6, 2023 8:29:56 PM

To whom it may concern,

I am a resident at Fair Oaks Ave in Oak Park. I live with my wife, two young children (7 & 3 YO) and our family dog. Me and my boys often play in the front yard because it is a little more conducive to sports / activities.

While we are out there - I'm always alarmed at how quickly cars come flying through the intersection to the north and down Fair Oaks Ave. It only takes one time for something catastrophic to happen - and it can so easily be avoided by adding a four way stop that our neighborhood is desperate for.

Please support our concerns by adding the four way stop to our block.

Thanks,

Kris Boulahanis

From:	Carrie Powers
To:	Transportation
Subject:	Re: Petition to implement traffic calming devices at the intersection of Berkshire and Fair Oaks
Date:	Wednesday, November 8, 2023 7:32:16 PM

To Whom It May Concern:

As an Oak Park resident living on the 1000 block of North East Ave, I travel by & through the intersection of Fair Oaks & Berkshire daily via car, bike & walking. It is because of this personal knowledge that I am in favor of the Village of Oak Park implementing calming devices at the intersection in an effort to create a safer environment for all. As it is, the intersection is neither a straight cross nor is it a four way stop. Therefore it is extremely confusing to motorists and has limited sight lines from the adjacent direction. I have seen motorists approach the intersection to walk & bike to and from school, the bus and Taylor Park. Please improve the intersection to make it safer.

Carrie Powers N East Avenue Oak Park, IL 60302

From:	rcendicott@sbcglobal.net
То:	Transportation
Subject:	Traffic light consideration at Berkshire & Fair Oaks
Date:	Wednesday, November 15, 2023 9:12:47 AM

To: Steven Pautsch, P.E., PTOE

This email is in response to the Village of Oak Park's Transportation Commission's review this coming November 29 to consider traffic calming measures at the intersection of Berkshire St. and Fair Oaks Ave.

Currently at the intersection of Berkshire and Fair Oaks there is "only" a stop sign on Berkshire. There should be one on Fair Oaks as well, making this intersection a 4-way stop. A 4-way here would replicate that recently installed at nearby Greenfield and East Ave. in which East' yield-to-adult-and-child sign was converted into a stop sign to match the existing stop sign at Greenfield. That yield sign might as well have not been there, because cars headed south on East from North Ave. seldom braked which I witnessed many times as a runner in the neighborhood. The Greenfield and East's 4-way now protects both foot traffic (St. Giles School is one block west) and vehicle traffic on Greenfield.

The same protection would avail the heavy foot traffic and vehicle traffic at Berkshire and Fair Oaks. In my 22 years of living at Fair Oaks Ave., which faces Berkshire at the northeast corner of Berkshire and Fair Oaks, I have seen many near-miss vehicle collisions at this intersection, particularly at morning the evening rush hours. A collision at those peak times not only would potentially injure auto occupants, but certainly threaten those on foot using the intersection – the many school children and their parents walking along Berkshire to Hatch Elementary to the east and to St. Giles School to the west, middle school kids using Berkshire to reach the bus stop at the northwest corner of Taylor Park, high schoolers riding bikes to and from OPRF and the many dog walkers going to and from Taylor Park.

Making this intersection a 4-way will save lives in future, but I would also challenge the Village to consider an "additional" traffic calming measure on Berkshire. More blatant speeding occurs on that street than on Fair Oaks. It is more heavily traveled, being an east-west through-street. Fair Oaks ends in a cul-de-sac at North Ave. Drivers cut down Berkshire to avoid the traffic light at Ridgeland and Division. In the speeder's mentality, if they don't stop at Berkshire and Fair Oaks, they cover 4 village blocks (Elmwood, Fair Oaks, East) without putting on the brakes between Ridgeland and Columbian. Drivers also know they have a clear field-of-vision at Berkshire and Fair Oaks because of the open side-yards of the houses there. Oak Park Police even are aware of the Berkshire speeders. In past, the police have staked out the Fair Oaks/Berkshire intersection without much success because speeders can espy the parked police vehicles and slow down as they approach the intersection.

A possible additional traffic calming measure for Berkshire might be:

<!--[if !supportLists]-->• <!--[endif]-->Adding speed zone signage without qualifiers to Taylor Park's perimeters of 20 or 25 mph. The current 20 mph zone signage contains the qualifier: "when children present." There often are not "children present" in the very early morning rush hour when a lot of the speeding occurs. There are a lot of dogs and their walkers, though. <!--[if !supportLists]-->• <!--[endif]-->Adding a speed monitor on Berkshire that flashes a car's speed in the Taylor Park zone as a warning (to wit, like the flashing speed sign currently at Lindberg Park).

<!--[if !supportLists]-->• <!--[endif]-->Adding a speed camera on Berkshire at the park for ticketing purposes.

<!--[if !supportLists]-->• <!--[endif]-->Adding a speed hump on Berkshire at the northwest corner of Taylor Park (like that nearby on East Ave. near North Ave.).

Sincerely, Craig Endicott Fair Oaks Ave. Oak Park, IL 60302 rcendicott@sbcglobal.net (cell)

From:	Hameeda Shaikh
To:	Transportation
Cc:	James Gagermeier
Subject:	Intersection of Berkshire and Fair Oaks
Date:	Wednesday, November 15, 2023 10:42:35 PM
Attachments:	Letter to Transportation commission Oak park. 11.15.2023.docx

Please kindly see attached letter in support of traffic calming measures at the intersection of Berkshire and Fair Oaks.

Thank you,

Hameeda Shaikh

November 15, 2023

#### TO: Transportation Commission, Oak Park

# RE: PETITION TO IMPLEMMENT TRAFFIC CALMING DEVICES AT THE INTERSECTION OF BERKSHIRE STREET AND FAIR OAKS AVENUE

Dear Commission,

I live on the 900 block of Fair Oaks Avenue, and have resided here since 2018. The intersection of Berkshire Street and Fair Oaks is a highly dangerous intersection. I have personally witnessed at least three near-miss collisions, including a vehicle versus bicycle incident and vehicle vs pedestrian incident. I have an elementary school-aged child and if I am able, I avoid the crossing altogether while walking to school.

I hope the commission will consider measures to make this intersection safe.

Sincerely,

Hameeda Shaikh

From:	Jodi Roque
To:	Transportation
Subject:	Fair Oaks/Berkshire traffic calming measure
Date:	Thursday, November 16, 2023 1:41:52 AM

To Whom This May Concern,

We moved to Oak Park in the summer of 2020 and have had ongoing concerns for pedestrian/bicycle/vehicle safety due to the configuration of the Fair Oaks/Berkshire intersection which at the NE corner of our property. People drive at high speeds up and down Fair Oaks and have daily "near misses" with cars and pedestrians traveling on Berkshire. Also, visibility is challenging due to the way the intersection is offset and we have seen many people nearly be hit as they are crossing to go to Taylor Park and Hatch. Many households do not let their kids walk to school (Hatch and St Giles) by themselves due to this problematic intersection.

Each person who lives on the nearby blocks is very concerned about safety at this intersection (as evidenced by our extensive list of signatures) and we have all witnessed many unsafe events. We implore you to consider our proposal and have unwavering support from our block.

Thank you for your time and consideration of this important safety issue. Additionally, please see the compelling letters from each of the houses surrounding this intersection (Kimmig/Endicott/Verheecke) as we all witness firsthand daily these dangerous "near misses."

With gratitude, Jodi Roque, MD and Dario Roque, MD

From:	Allison Rosenwinkel
To:	Transportation; Jodi Roque; Paul Demyanovich
Subject:	Petition to Implement Calming Device - Berkshire and Fair Oaks Ave
Date:	Thursday, November 16, 2023 6:45:03 AM
Attachments:	Berkshire-FairOaks-StopSign-Application.pdf

Hi Steven,

Thank you for your consideration to implement a calming device at the intersection of Berkshire and Fair Oaks Ave.

My name is Allison Rosenwinkel and my husband Paul and two kids Miles (6) and Maxine (3) live at Fair Oaks Ave, Oak Park, IL 60302. We are very much in support of adding a stop sign to the corner of Berkshire and Fair Oaks.

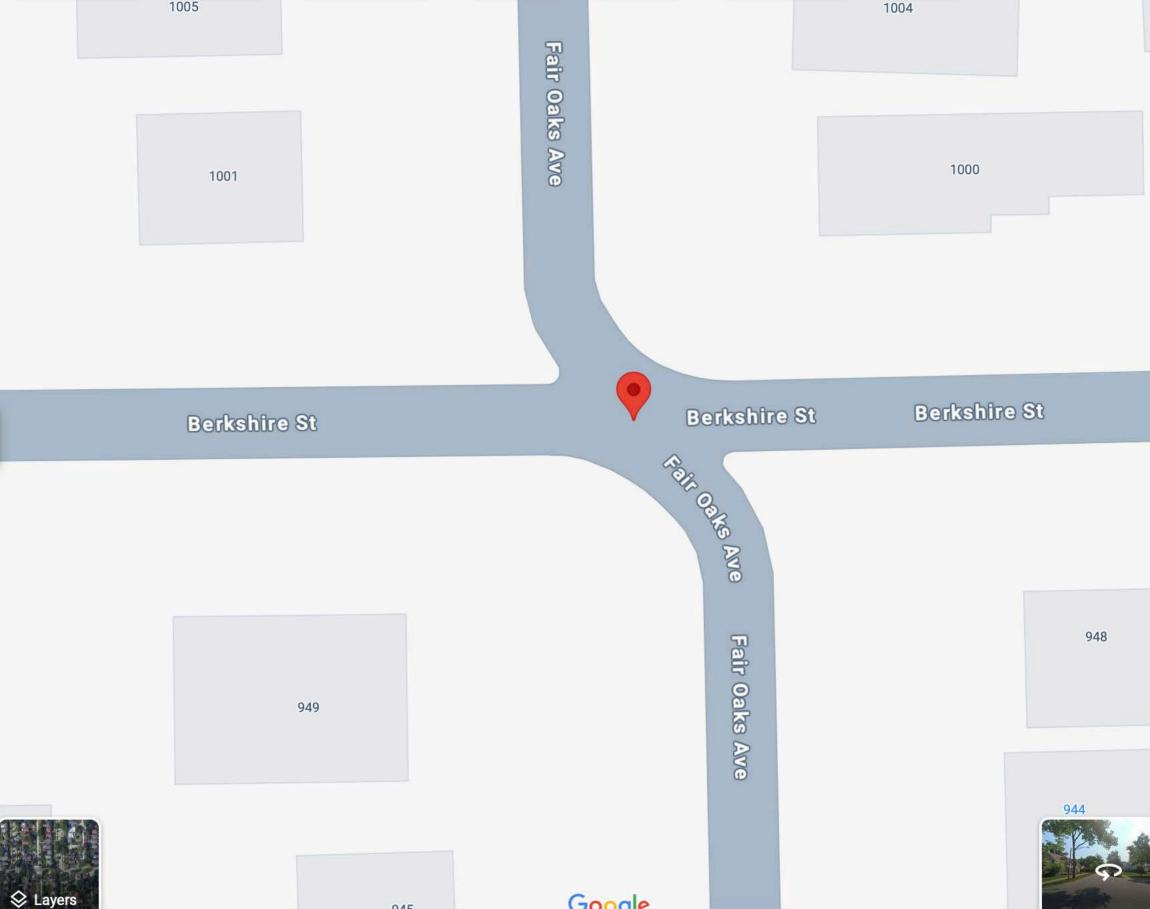
We have lived in this house and on this block for almost 7 years and have witnessed countless near accidents on that corner. Our kids cross the intersection at Fair Oaks and Berkshire every morning to walk to school at Hatch and the cars **DO NOT SEE THE KIDS** because of how the road curves. The intersection is currently a 1 way stop (which is great) but because of the "jig jog" on Fair Oaks, it makes it very difficult to see and anticipate pedestrians. I have also had trouble with this myself while driving. For the drivers, often the cars that have <u>already stopped</u> at the stop sign on Berkshire wrongly anticipate that Fair Oaks will be stopping and <u>proceed into cross-traffic</u> when another car is approaching. This is very dangerous and I have witnessed many near accidents because of this.

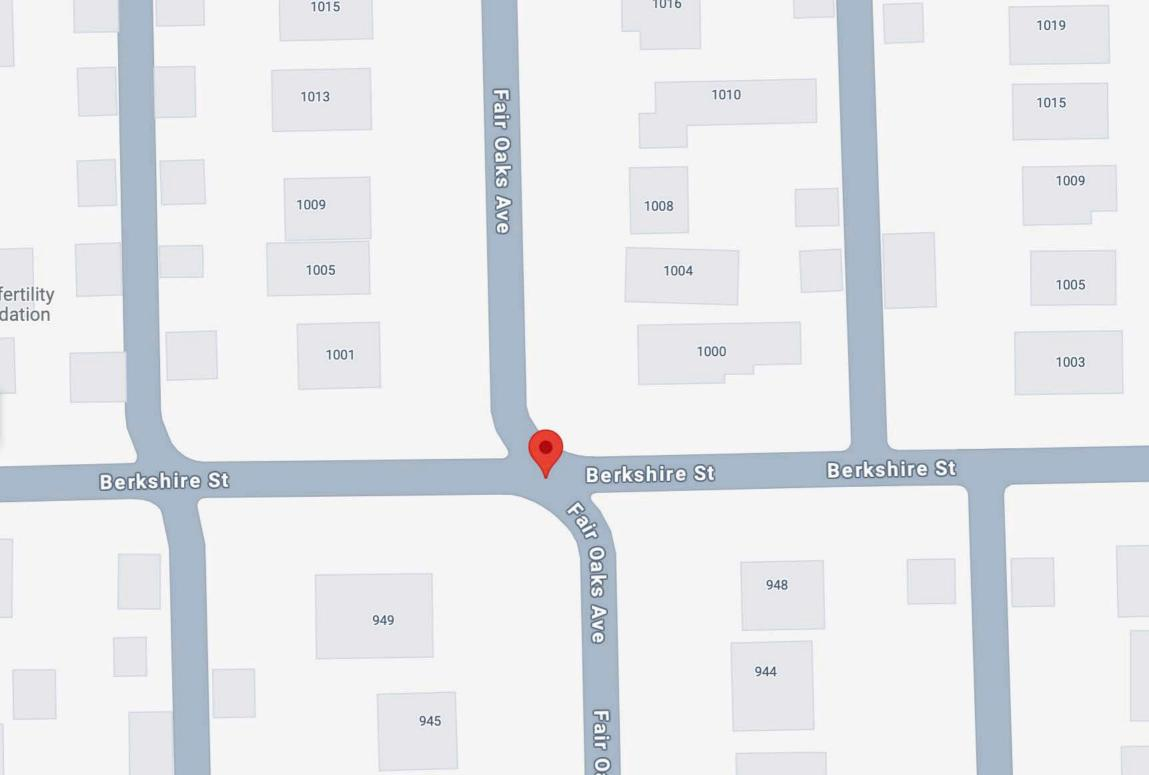
Please see screenshots attached from google maps which show the expanse of the intersection and how far a driver has to scan for pedestrians while driving North and South on Fair Oaks. As you can see the trees and configuration of the road makes it very challenging to do this successfully during the day. Nighttime is even more difficult. You can also see how drivers on Berkshire also struggle with anticipating cars speeding down Fair Oaks.

We really believe that the addition of a stop sign on Fair Oaks would make this intersection much safer for our community.

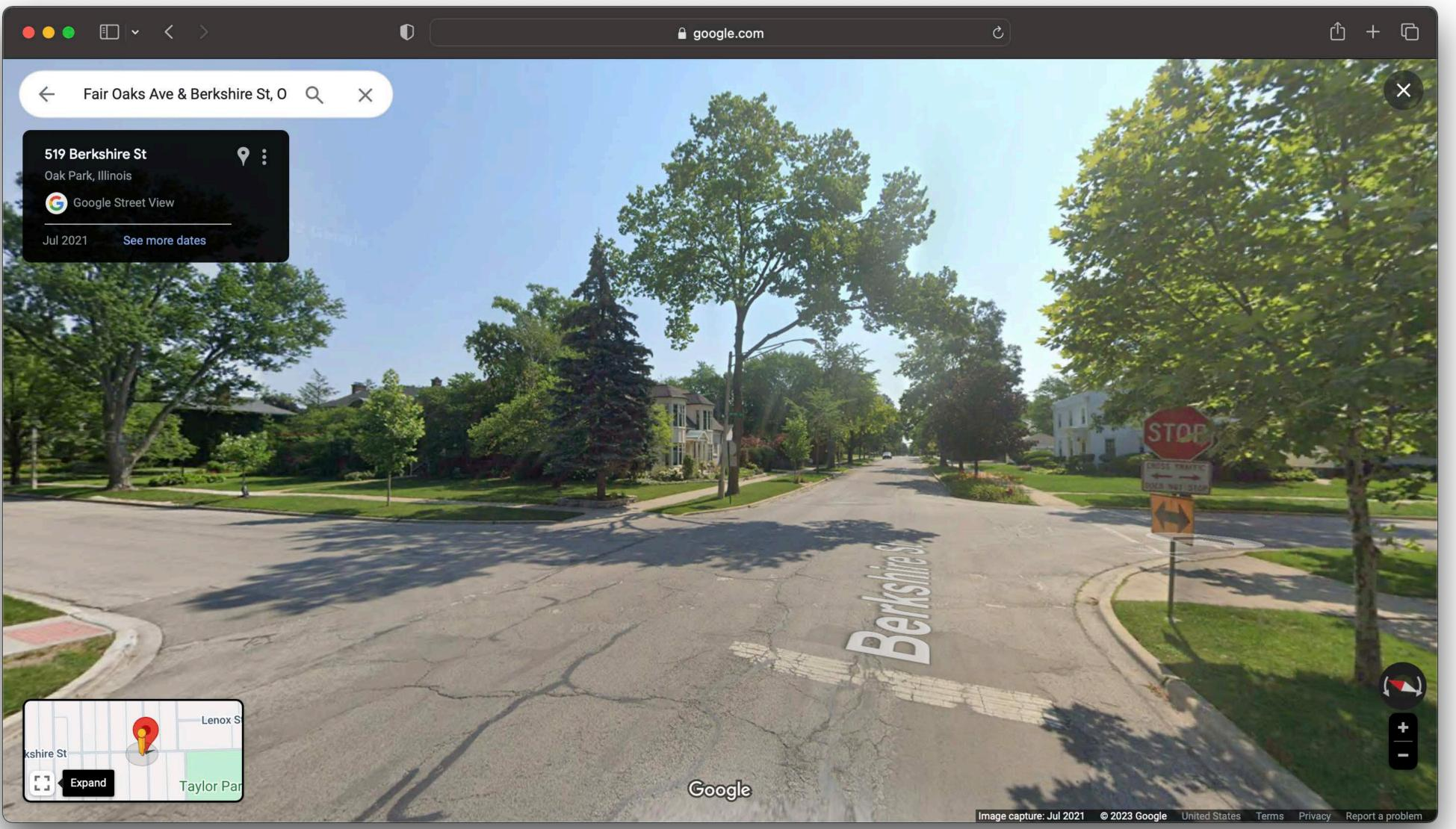
Thank you for your time and consideration, Allison Rosenwinkel & Paul Demyanovich

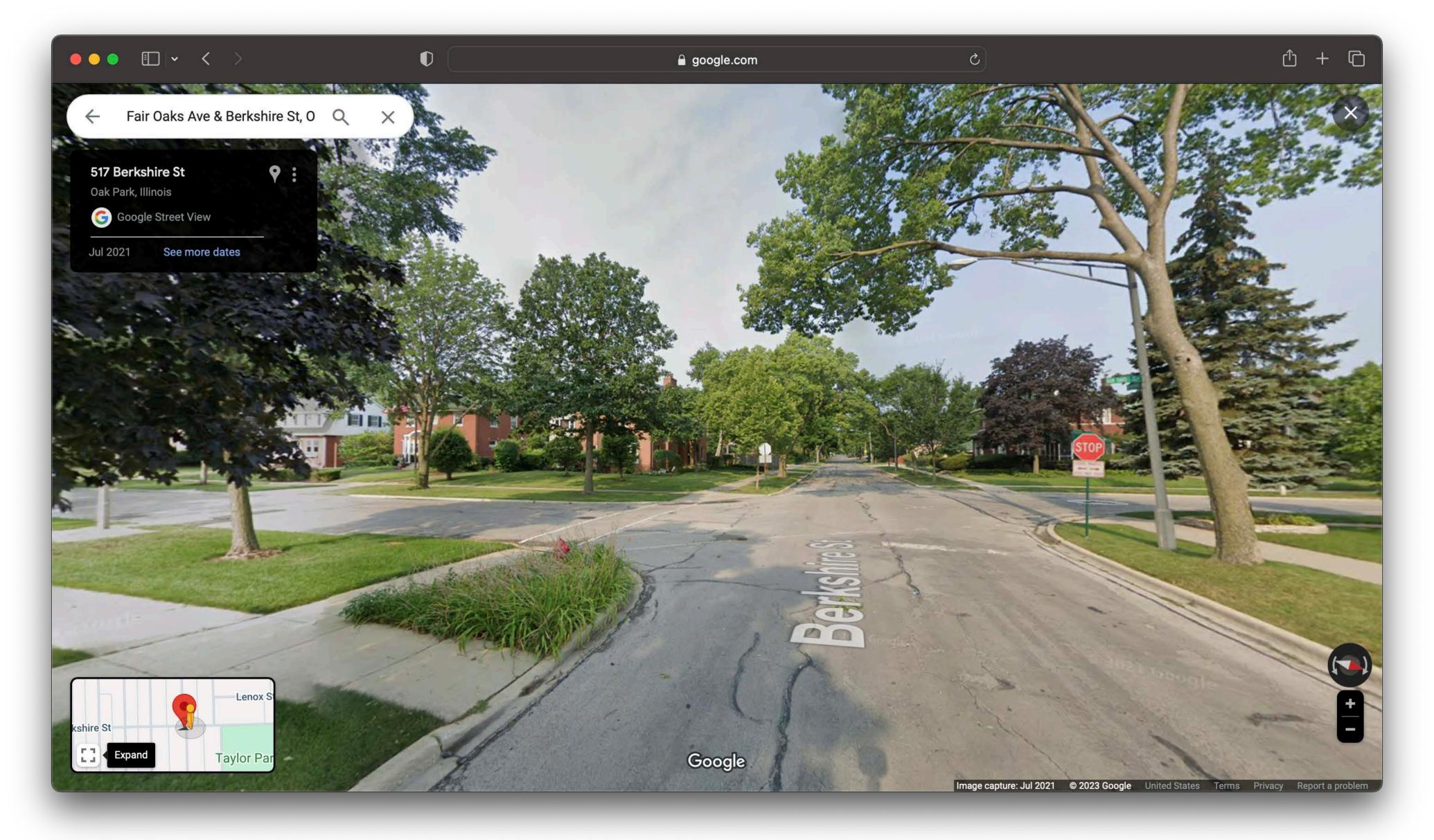
ALLISON ROSENWINKEL
Owner & Co-Founder

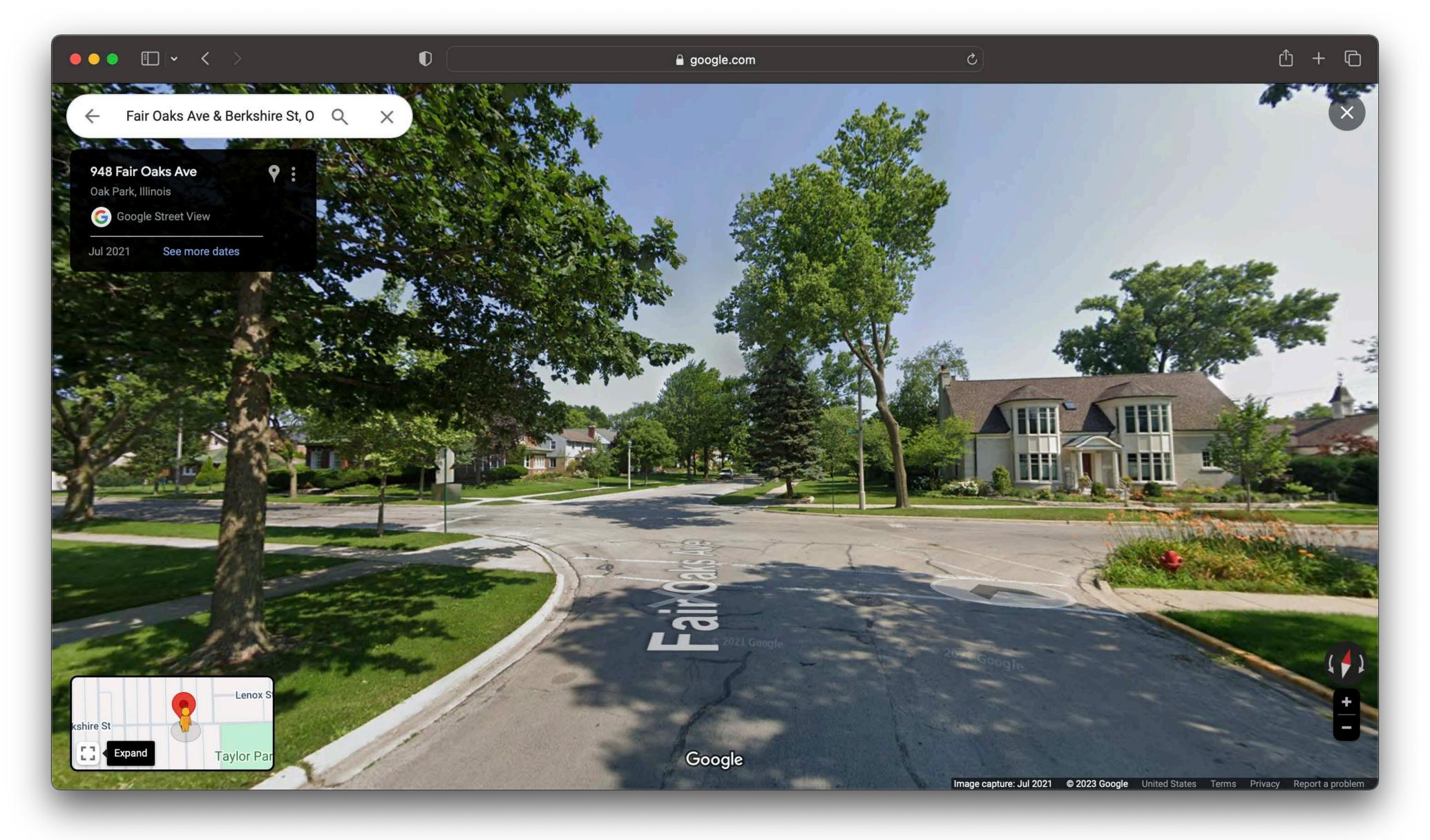




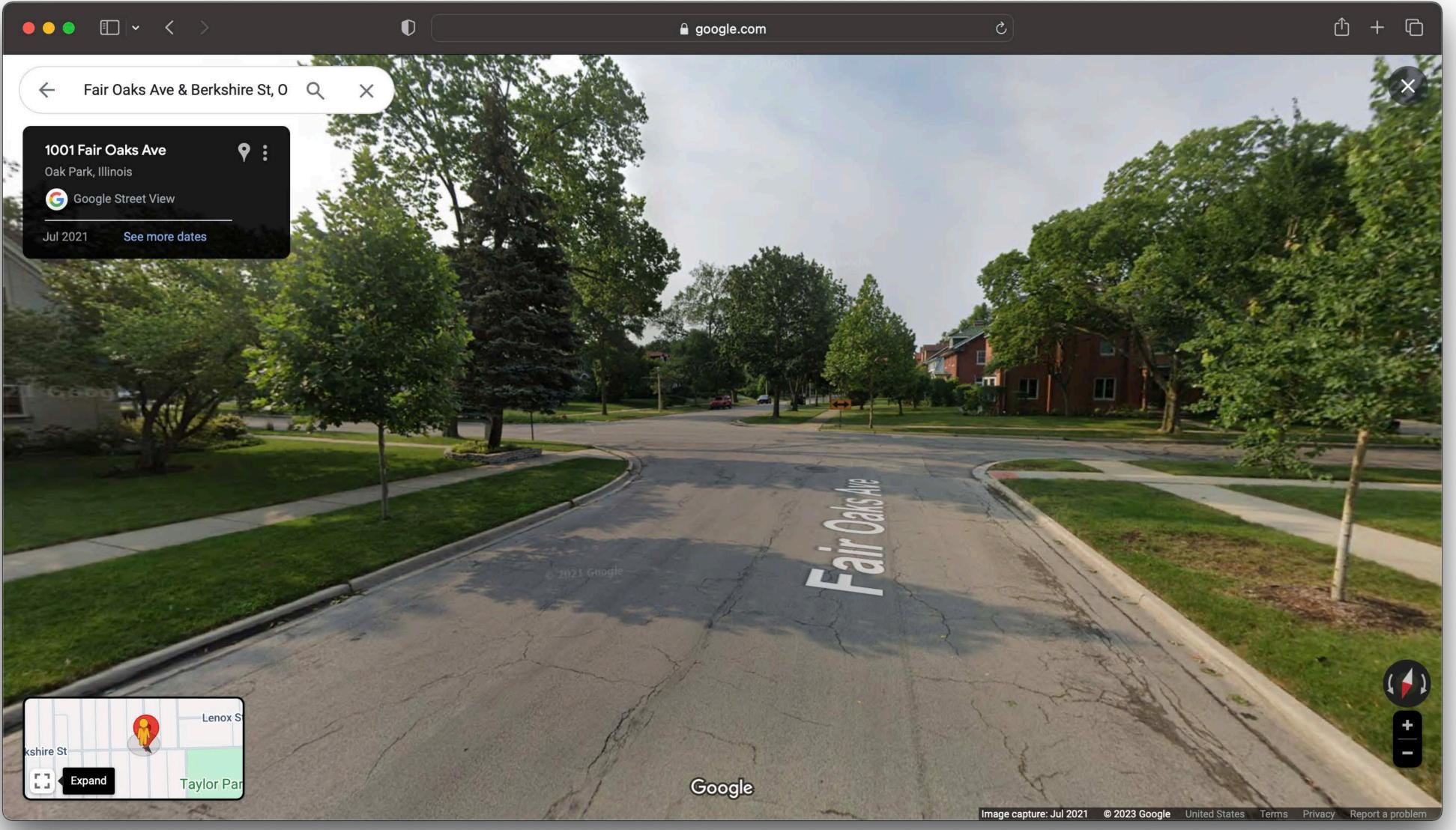












From:	katy loster
То:	Transportation
Subject:	Support of Stop Sign at Fair Oaks/Berkshire
Date:	Thursday, November 16, 2023 11:14:33 AM

#### Hello:

I live a few houses down from an intersection under consideration for a new stop sign at Fair Oaks and Berkshire. I write in support of it, having lived nearby for 5 years and seeing the constant confusion and near misses from cars driving through the intersection. While I know there has been recent construction on Berkshire that included some traffic calming measures, I don't think this will change the issue at the intersection, where most cars traveling east/west think the north/south cars will stop. With so many small children in the area, including my 5-and 8-year-old, who pass through the intersection frequently on the way to Hatch or Taylor Park, it seems particularly worthwhile to add a stop sign there.

Thank you, Katy Loster

From:	Cole Wenzel
То:	Transportation
Subject:	Traffic calming measure at Fair Oaks and Berkshire
Date:	Thursday, November 16, 2023 11:37:49 AM

Good morning,

A proud resident of Fair Oaks Ave, I'm writing to express our family's unwavering support for the traffic calming measure at Fair Oaks and Berkshire. We have two young children and are very concerned about their safety when approaching the intersection and would be grateful for the traffic calming measure to be implemented.

Thank you,

--Cole Wenzel wenzel.cole@gmail.com

From:	<u>CB</u>
To:	Transportation
Subject:	Berkshire/Fair Oaks Intersection - Experience with Intersection
Date:	Thursday, November 16, 2023 12:27:44 PM

#### Hi,

I received a letter from the city regarding the intersection of Fair Oaks/Berkshire regarding traffic calming measures.

I live on East Ave and we walk our 3 smaller children to and from school (Hatch). Families prefer walking on Berkshire vs. going down Division, 1) because it's closer and 2) to avoid all of the cars.

This intersection noted in the letter is particularly dangerous for children. Motorists going down Fair Oaks will use this street and East Avenue to get to North Ave. Motorists prefer the side streets when Ridgeland, Augusta, and Oak Park Ave have too much traffic. If there isn't a stop sign, they also prefer these streets to speed. I consistently notice speeding on East Ave, Fair Oaks, Berkshire.

As a motorist, if you are not familiar with the area, drivers going down Berkshire will assume Fair Oaks has a stop sign. They will stop and go, despite you approaching. If you are on Fair Oaks, you have to slow down because the other motorist thinks you are going to stop, but you have the right of way. The motorists who don't slow down on Fair Oaks will end up slamming on their brakes. Then there's honking and some road rage, because of the confusion. Especially around school time or evening traffic these occurrences are frequent. Additionally, many drivers are on their phones and distracted. To mitigate confusion, it would be helpful to have a 4-sign stop and trim vegetation around the stop signs.

I constantly worry that a distracted driver will hit a child. I hope you will consider choosing a safer option for this intersection.

Best, Chaffee

From:	Molly Snow
To:	Transportation
Subject:	Intersection of Fair Oaks and Berkshire
Date:	Thursday, November 16, 2023 2:34:24 PM

To whom it may concern:

Please consider implementing traffic calming measures to the intersection of Berkshire Street and Fair Oaks Avenue. I have been a resident of Fair Oaks Avenue for almost eleven years and have witnessed countless near accidents involving both cars and pedestrians near this intersection. There is a general disregard for a residential speed limit much of the time, and vehicles are frequently racing down the street. The lack of a stop sign for the Fair Oaks North/South traffic adds to the danger of this rushing traffic as people are confused and vehicles are moving too fast to be cautious of traffic coming across on Berkshire.

This intersection poses a real danger for the children and adults alike in the neighborhood. Anything that could be put in place to help at least slow this traffic would benefit everyone on Fair Oaks and Berkshire as well as the surrounding streets.

Thanks very much Molly Snow Fair Oaks Avenue

From:	Kathleen Capone
То:	Transportation
Subject:	Corner of Fair Oaks and Berkshire
Date:	Thursday, November 16, 2023 4:08:36 PM

I live at the corner of East and Berkshire and travel the Fair Oaks/ Berkshire intersection several times a day, both walking and in the car. The jog in the intersection seems to confuse people going north or south on Fair Oaks and east or west on Berkshire. The intersection sees a lot of traffic as people are traveling to/from both Hatch and St. Giles schools, and to/from Taylor Park. I believe a 4-way stop would help!

Kathy Capone N. East

Sent from my iPad

From:	Morgan Crouch
To:	Transportation
Subject:	Traffic Calming Measure Petition at Fair Oaks and Berkshire
Date:	Thursday, November 16, 2023 5:28:54 PM

Good evening,

I'm writing to express our family's unwavering support for the traffic calming measure at Fair Oaks and Berkshire. We have two young children and are very concerned about their safety when approaching the intersection and would be grateful for the traffic calming measure to be implemented.

Thank you, Morgan Wenzel Fair Oaks Ave

From:	<u>Kim Gotti</u>
To:	Transportation
Cc:	<u>Jodi Roque; Kathy Starr; Jim Gotti</u>
Subject:	Proposed Traffic Calming Device at the 900/1000 Blocks of Fair Oaks Avenue
Date:	Thursday, November 16, 2023 8:48:32 PM

## Mr. Pautsch,

Good evening. My name is Kim Gotti and I live at Fair Oaks Avenue Oak Park, IL. My husband, Jim, and I have lived at this address since March 2020 when we purchased our home. We now have two children Samantha, 21, and Luke, 18, both of whom have grown up in this house.

I apologize for the lateness of this letter as I know it was due at 5:00 PM today but I hope you will accept my comments for the agenda and review of the proposed traffic calming device at the intersection of the 900/1000 Block of Fair Oaks at the meeting on November 29. Unfortunately, I am unable to make this meeting.

I have lived one house away from this corner for 23 years. There are many reasons why I support, if not insist, the installation of a second set of stop signs at this intersection.

First, at the east/west corners of Berkshire, there is a stop sign with sub sign noting that the cross traffic does not stop. The north/south road has an unusual "S" turn meaning the road is not straight but requires drivers to make a slight right or left turn to continue traveling north or south respectively. The sheer anomaly of this road should demand that stop signs be installed. Many drivers do not slow down or realize the road turns creating a possible danger for anyone crossing the street or traveling east/west on Berkshire that does not obey their own stop sign. I have seen many close calls over the years that I have lived in my home. Stop signs going north or south would mitigate this risk.

Second, as I noted above, many drivers heading east/west on Berkshire do not obey the traffic sign and assume traffic heading north/south on Fair Oaks have a stop sign. Right or wrong this creates a dangerous opportunity for a mid-intersection collision.

Third, between 7:30 - 8:00 and 3:00 and 3:15, this intersection gets busy with parents and children traveling from or to Hatch School on Ridgeland or St. Giles School on Columbian. With traffic not required to stop when heading north or south, and the same reasons I have mentioned above, there is opportunity for not only a collision but hitting a pedestrian due to wrongful assumptions on whether cars will stop or if cars are speeding through and pedestrians assume they will obey

the stop signs.

Fourth, I have witnessed numerous rebellious drivers over the years drive through this intersection at speeds of over 50 mph presumably looking for an adrenaline rush of going "around" this S curve at high speeds or other reason for speeding. Some have slammed the brakes attempting to create purposeful skid marks. This is beyond dangerous given the number of elementary age school children in this neighborhood who often run into the streets to retrieve balls or ride their bikes in the middle of the street for fun. While parents have an obligation to teach their children not to do this, we all know small children are going to run into the street and we should be presumptuously cautious. Adding a stop sign at these corners would at the very least create a deterrent from this reckless driving opportunity.

In short, I and my neighbors have been working to get these stop signs installed for years. I am baffled at the process when it seems like such an easy fix. A similar example is when the stop signs were installed at the corners of East and Division. While I realize Division is a major thoroughfare, it has helped reduce the speeding on Division that was common.

I respectfully request that the Transportation Commission approve this traffic calming measure at the 900/1000 blocks of Fair Oaks Avenue.

Thank you.

Kim Gotti Fair Oaks Avenue Oak Park, IL 60302

From:	Bryce R Martin
To:	Transportation
Subject:	Petition for traffic control at intersection of Berkshire and Fair Oaks
Date:	Thursday, November 16, 2023 8:51:26 PM

To whom it may concern,

We live on the 1000 block of N East Ave and have 2 young girls that are always walking near this intersection to meet their friends. We have many friends that live right on Fair Oaks so we frequent the intersection on foot quite often as well. We have personally seen countless vehicles completely run that stop sign going East/West and West/East!

The intersection should be a 4 way to begin with as it has a unique curve. Drivers are constantly confused approaching as vision lines are difficult. No one speeding through on Berkshire knows that there is NO stop sign North/South on Fair Oaks.

Please please install some type of speeding prevention mechanism before someone is seriously injured or worse!

Thank you,

Bryce Martin N East Ave

From:	Lucas Kimmig
To:	Transportation
Subject:	Homeowner's letter Fair Oaks/Berkshire
Date:	Thursday, November 16, 2023 9:04:53 PM
Attachments:	Letter to Village Re Intersection.docx

Dear Village of Oak Park,

We are looking forward to the upcoming meeting regarding traffic calming measures for the intersection on Fair Oaks Ave and Berkshire St, thank you for considering this.

We wanted to also express our thoughts regarding what we believe is a dangerous intersection.

Thank you and all our best,

Lucas and Norma

Dear Village of Oak Park,

We live at Fair Oaks Ave, at the corner of the Berkshire St and Fair Oaks Ave intersection and I would like to share our experience with the intersection in question.

Berkshire St can be a busy thoroughfare for east-west traffic through Oak Park. It appears to be an attractive route for drivers who are seeking to avoid vehicle traffic and/or traffic lights on larger streets, which would better suited for the purpose of traversing Oak Park. This alone causes problems, as drivers often speed along this route, not rarely completely ignoring stop signs. This alone is concerning, especially given that this is an important route for school children heading to Hatch Elementary School. One particularly scary incident led to the near collision of one of our neighborhood children with a recklessly speeding vehicle who did not stop for the stop sign.

The intersection with Fair Oaks is, however, a particularly challenging node along this route. I would like to highlight two areas of special concern. First, this is a two-way stop sign intersection, which confuses drivers frequently. Drivers often assume that this is a four-way stop sign and do not yield to traffic crossing the intersection in north-south (or vice versa) direction, at times leading to near-accidents. When working from home, this is quite noticeable by the frequent honking that this intersection causes. Secondly, the unique construction of the intersection compounds this problem. Fair Oaks Ave does not continue in a straight line, but is off-set at the intersection. To drivers heading northbound, this appears like a T-intersection. To drivers crossing Fair Oaks on Berkshire St, the offset nature makes it very difficult to see traffic (including bicyclists) and to yield appropriately, increasing the risk of collisions.

The lack of adherence to road rules on Berkshire St and the dangerous intersection at Berkshire/Fair Oaks has been a source of concern for us and our neighbors for quite some time. There are many kids and bicyclists in the neighborhood and we worry about their safety. We would greatly welcome traffic calming measures and, at the very least, a conversion to a 4-way stop sign.

Kind regards,

Lucas and Norma Kimmig

# Memorandum

Traffic Analysis



## Civiltech Engineering, Inc. www.civiltechinc.com

Two Pierce Place, Suite 1400 Itasca, IL 60143 Phone: 630.773.3900 Fax: 630.773.3975

30 N LaSalle Street, Suite 3220 Chicago, IL 60602 Phone: 312.726.5910 Fax: 312.726.5911

# Transportation Design Traffic Engineering Civil Engineering Construction Engineering Environmental Studies Water Resources Structural Design Right of Way Urban Design Transportation Planning Program Management

# **Technical Memorandum**

Date:	November 9, 2023
То:	The Transportation Commission
From:	Civiltech Engineering, Inc.
Re:	Traffic Analysis for a Traffic Calming Petition Berkshire Street and Fair Oaks Avenue

## I. INTRODUCTION

On April, 16 2021 the Village of Oak Park received a petition to implement a traffic calming measure at the intersection of Berkshire Street and Fair Oaks Avenue. The residents expressed concern regarding sight distance and safety issues at the intersection given that there are no stop controls on the Fair Oaks Avenue approaches. Signatures representing 55% of the street frontage were collected on the petition. The petition was certified as valid.

at

In response to these concerns and at the Village of Oak Park's request, Civiltech Engineering, Inc. has completed a traffic evaluation of the intersection of Berkshire Street and Fair Oaks Avenue. This study assesses intersection traffic data and recommends applicable countermeasures from the Village of Oak Park's traffic calming toolbox.

Four emails were received in favor of the petition as part of the public testimony.

## **II. SCORING CRITERIA**

A numerical score is calculated for six measures that are typical reasons for a petition to be submitted. The maximum possible score is 100 points. A minimum score of 25 is required in order to bring the petition before the Transportation Commission. The scoring criteria can be found in **Exhibit 1**.

The total score for the Berkshire Street and Fair Oaks Avenue intersection is 33. This exceeds the minimum score necessary to submit the petition to the Transportation Commission for review and recommendation.

## **III. EXISTING CONDITIONS**

Berkshire Street is a 30-foot-wide east-west local street with one lane in each direction. Berkshire Street is under two-way stop control at Fair Oaks Avenue Avenue (east and west legs). The east and west legs of the adjacent streets along Berkshire Street are under two-way stop control. Fair Oaks Avenue is a 30-foot-wide



www.civiltechinc.com

north-south local street with one lane in each direction. Stop signs are present on the north and south legs of Fair Oaks Avenue to the north at Greenfield Street and to the south at Division Street. Both streets have a posted speed limit of 25 mph. There are marked crosswalks across all four legs of the intersection. On-street parking is permitted on both sides on all four legs of the intersection. Taylor Park, an open space containing picnic areas, tennis courts, and a soccer field is situated 500 feet to the east on the south side of Berkshire Street. A location map is attached as **Exhibit 2A** and an aerial image of the intersection is included as **Exhibit 2B**.

Although Fair Oaks Avenue was previously designated as part of the Bicycle Boulevard/Neighborhood Greenway network, that route has recently been recommended to shift one block to the east to Elmwood Avenue.

## IV. VEHICULAR, BICYCLE, AND PEDESTRIAN DATA

## A. Intersection Data

In order to quantify traffic, pedestrian, and bicycle volumes in the vicinity of the site, counts were conducted on September 20<sup>th</sup>, 2023 (Wednesday) using a Miovision Scout video camera system at the intersections of Berkshire Street and Fair Oaks Avenue. Counts were conducted from 7-9 A.M. and 2-6 P.M. The traffic data was collected on a weekday with typical traffic patterns and while school was in session. Weather during the counts was conducive to bicycle and pedestrian activity as it was dry with a high temperature near 80 degrees.

The traffic count data shows that the morning peak hour occurs between 7:15 A.M. to 8:15 A.M. and the evening traffic volume is highest between 4:30 P.M. to 5:30 P.M. Overall results of the traffic count are presented below in **Table 1**. Peak hour traffic volume diagrams showing the vehicular and bicycle turning movement volumes are provided in **Exhibit 3A and Exhibit 3B**. The east and west approaches have higher volumes compared to the north and south intersection approaches. Turning volumes on all four legs are very light. The data also shows a relatively high pedestrian and bike volume during the morning peak hour along the north and south legs. The crosswalk volumes are presented in **Table 2** and the comprehensive source traffic data is attached to this report in **Appendix A**.

	6-Hour Volume (veh/day)						
Intersection Leg	Passenger	Single-Unit	Bikes on	6-Hour			
	Cars	Trucks	Road	Total			
South	117 (83%)	5 (4%)	19 (13%)	141			
North	98 (87%)	2 (1%)	13 (12%)	113			
West	271 (90%)	7 (2%)	24 (8%)	302			
East	363 (89%)	5 (1%)	41 (10%)	409			
<b>Overall Intersection</b>	849 (88%)	19 (2%)	97 (10%)	965			

## Table 1. Traffic Volume Data Summary



Technical Memorandum Page 3 of 5 www.civiltechinc.com

## Table 2. Crosswalk Data Summary

	6-Hour Volume					
Intersection Leg	Pedestrians	Bike on Crosswalks	6-Hour Total			
South	66 (45%)	80 (55%)	146			
North	53 (31%)	121 (69%)	174			
East	3 (10%)	27 (90%)	30			
West	18 (36%)	32 (64%)	50			
Overall Intersection	140 (38%)	260 (62%)	400			

## B. Mid-Block Data

Additional traffic data was collected mid-block on the four legs of the intersection over a 48-hour period using radar counters. One component of this data is Average Daily Traffic (ADT) as summarized in **Table 3**. With a volume of 1,250 vehicles per day, Berkshire Street volume is typical of Oak Park streets. Volume on Fair Oaks Avenue is around 550 vehicles per day which is somewhat less than those on typical Oak Park Street, which range between 800 and 1,200 vehicles per day. Speed data was another component of the mid-block data collection effort. **Exhibit 4** illustrates the ADT and speed data by direction on each leg. Raw speed and volume data for each leg of the intersection is attached to this report in **Appendix B**. Metrics quantifying various aspects of this data are presented in **Table 3**.

		Percentage of Motorists Above or Below Posted Speed Limit in 5 mph Bins During Study Period*							%	85 <sup>th</sup>	
Location	Direction	> 5 mph below	4.9 to 2.5 mph below	2.5 to 0.1 mph below	0.1 to 2.5 mph above	2.5 to 5 mph above	5 to 9.9 mph above	> 10 mph above	Above 25 mph	Percentile Speed (mph)**	ADT
Berkshire	EB	427 (38%)	203 (18%)	261 (23%)	141 (12%)	65 (6%)	31 (2.7%)	3 (0.3%)	21%	26	566
Street East Leg	WB	477 (35%)	332 (25%)	321 (24%)	143 (10%)	55 (4%)	26 (1.9%)	2 (0.1%)	17%	25	678
Berkshire	EB	305 (30%)	203 (20%)	277 (27%)	135 (13%)	66 (7%)	31 (3%)	0 (0%)	23%	26	508
Street West Leg	WB	521 (35%)	356 (24%)	315 (21%)	192 (13%)	71 (5%)	32 (1.7%)	5 (0.3%)	20%	26	746
Fair Oaks	NB	152 (32%)	76 (16%)	113 (23%)	66 (14%)	43 (9%)	22 (4.5%)	8 (1.5%)	29%	27	240
Avenue North Leg	SB	127 (31%)	67 (17%)	88 (22%)	60 (15%)	36 (9%)	16 (4%)	7 (2%)	30%	27	200
Fair Oaks	NB	183 (28%)	80 (12%)	130 (20%)	124 (19%)	78 (12%)	50 (7.5%)	10 (1.5%)	40%	28	328
Avenue South Leg	SB	182 (28%)	87 (13%)	145 (22%)	115 (18%)	77 (12%)	40 (6%)	7 (1%)	37%	28	326

## Table 3. Speed and Volume Data Summary

\* Data was collected from Wednesday, October 19<sup>th</sup>, 2022 through Thursday, October 20<sup>th</sup>, 2022.

\*\* 85<sup>th</sup> percentile speed is the speed at or below which 85 percent of the drivers travel on a road segment.



Civiltech Engineering, Inc.

www.civiltechinc.com

Technical Memorandum Page 4 of 5

A review of the Berkshire Street speed data shows a greater than 75% compliance rate with the 25 mph speed limit and that more than 95% of the vehicles are traveling less than 5 mph over the speed limit. This suggests that majority of the vehicles on Berkshire Street are operating close to the speed limit. This is likely because the proximity of stop signs to the east and west are moderating speeds near Fair Oaks Avenue.

Speeds on Fair Oaks are slightly higher with 29% and 30% vehicles exceeding the 25 mph limit on the north leg northbound and southbound respectively while 40% northbound and 37% southbound vehicles are exceeding the 25 mph limit on the south leg. This is likely due to the longer distance to the nearest stop signs to the south at Division and to the north at Greenfield.

The speed profiles on both Berkshire Street and Fair Oaks Avenue are both fairly typical for residential streets and Oak Park.As is the case on almost all streets locally, regionally, and even nationally, there is a small percentage (1% to 2%) of drivers that blatantly disregard the law and drive faster than 10 miles per hour over the speed limit.

## V. CRASH ANALYSIS

In order to evaluate safety trends at the Berkshire Street and Fair Oaks Avenue intersection, reported crash data was obtained from the IDOT Safety Portal and the Village of Oak Park from September 2018 through August 2023, a five-year period. This data shows that there was no intersection-related collision during the five-year period. A collision diagram can be found in **Exhibit 5**.

Crash rates describe the number of crashes in a given period as compared to the traffic volume. These are calculated by dividing the total number of crashes at a given roadway section or intersection over a specified time period (typically three to five years) by a measure of exposure, which for this study is the traffic volume. Comparing the current crash rate to the critical crash rate can help determine how an intersection or roadway section is performing from a safety perspective.

The number of reported crashes that occurred over a five year period at Berkshire Street and Fair Oaks Avenue is zero. The Average Daily Traffic (ADT) for the intersection of Berkshire Street and Fair Oaks Avenue as determined by the Villages' 1997 area-wide traffic study was 1,649 vehicles. Using this data, the crash rate for the Berkshire Street and Fair Oaks Avenue intersection is 0.00 accidents per million entering vehicles (Acc/MEV). This crash rate is below the critical crash rate calculated for the north section of the Village (from Augusta to North Avenue between Harlem Avenue and Austin Boulevard) as determined in the area-wide traffic study of 1997 (0.686 Acc/MEV).

## VI. PRELIMINARY ALL-WAY STOP CONTROL WARRANT ANALYSIS

The petition submitted to Oak Park specifically requested the installation of stop signs on Fair Oaks Avenue. Therefore, the need for all-way stop control was assessed to determine whether any of the four criteria in the 2009 MUTCD are satisfied. Based on a review of these warrants, it is concluded that traffic and pedestrian volumes at the intersection of Berkshire Street and Fair Oaks Avenue are too low to meet any of the all-way stop warrant criteria. Additionally, there are fewer than five reported crashes of types susceptible to correction by an all-way stop within a 12-month period, so



www.civiltechinc.com

Technical Memorandum Page 5 of 5

crash experience is not met either. Therefore, the intersection of Berkshire Street and Fair Oaks Avenue does not satisfy any of the criteria to merit the consideration of multi-way stop control. Additionally, stop signs are present to the north at Greenfield Street and to the south at Division Street. If stop signs were installed at Fair Oaks Avenue, drivers could become frustrated with the succession of stop signs and stop compliance could decrease, compromising safety.

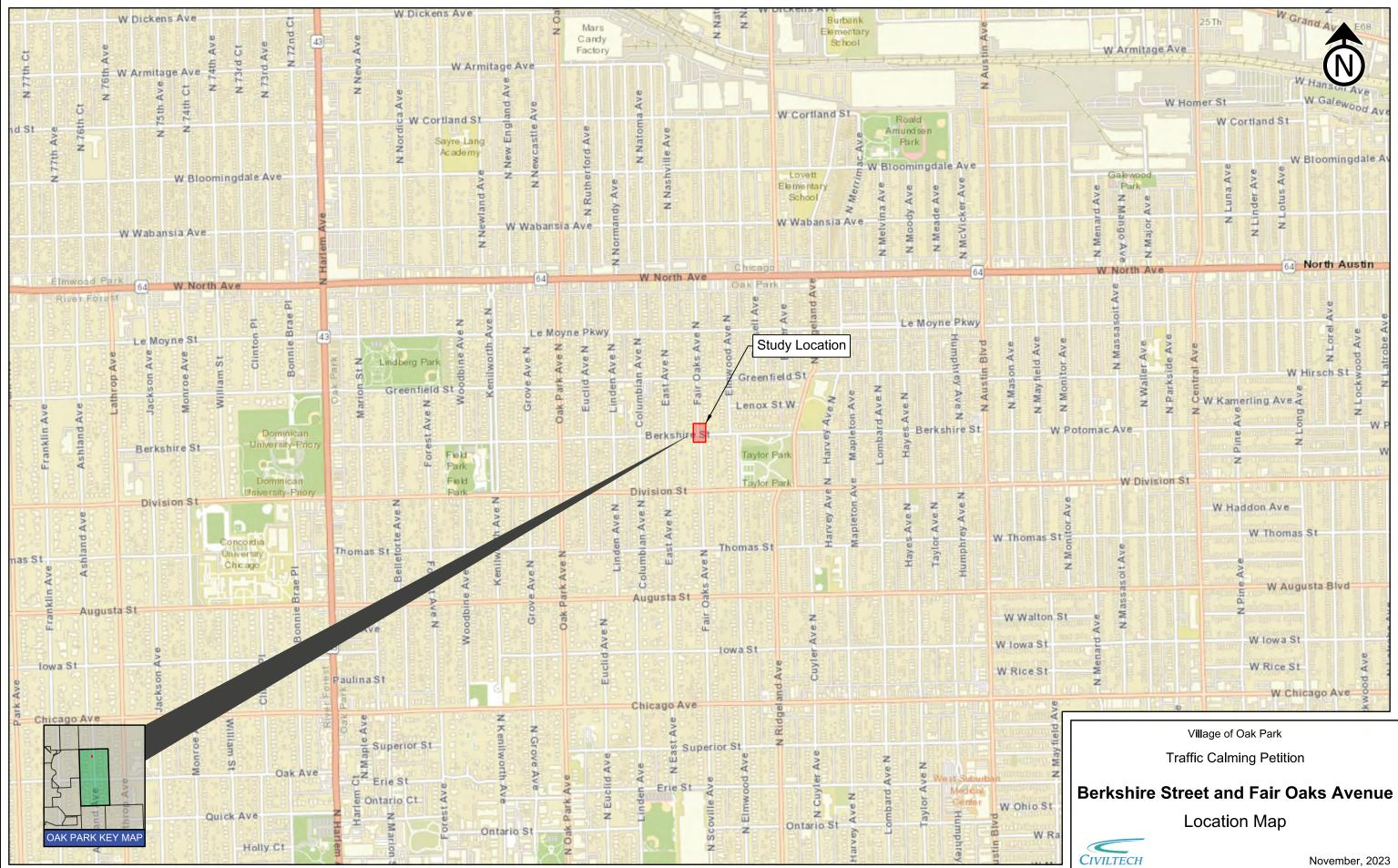
## VII. DISCUSSION AND RECOMMENDATION

The Traffic Calming Toolbox (shown in **Exhibit 8**) highlights the different calming measures that can be used to address resident-generated petitions for traffic calming as approved by the Village of Oak Park. These measures were assessed to determine suitable treatments for the Berkshire/Fair Oaks intersection.

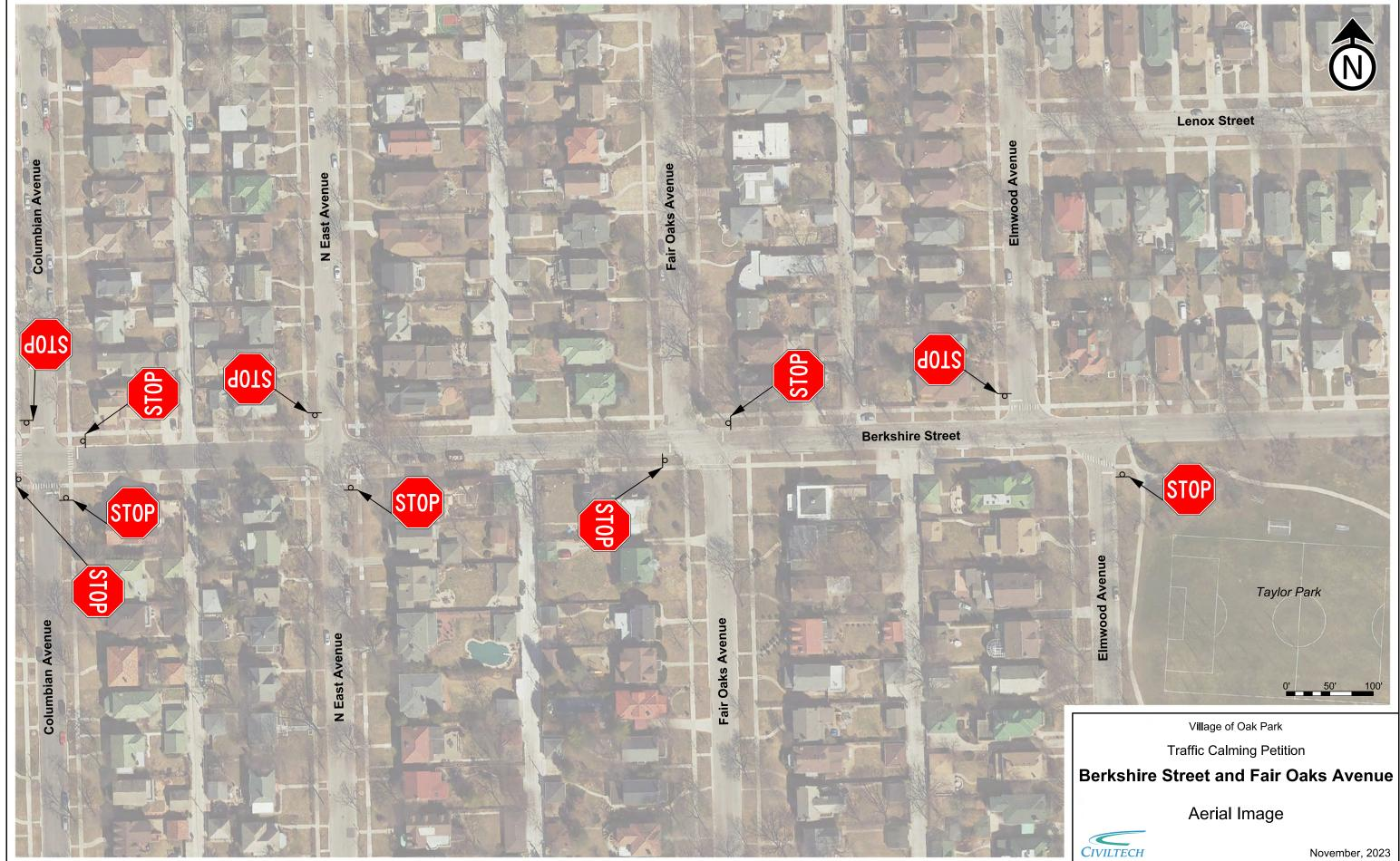
Given a review of the comprehensive set of data, the intersection of Berkshire Street and Fair Oaks Avenue seems to be operating safely and efficiently and does not warrant additional stop controls. However, during a field check of the intersection, it was noted that sight distance is limited at the northeast corner of the intersection due to a spruce tree on private property. This is shown in the photo included in **Exhibit 7**. According to the Code of the Village of Oak Park, Chapter 25-1-8 D: "Branches of trees and bushes overhanging in the clear sight area shall be trimmed to a height of no less than seven feet (7') from the ground, or higher if necessary." In order to follow the Village code, the spruce tree branches on the northeast corner of the intersection should be trimmed to a height of no less than seven feet from the ground to improve visibility of cross street traffic. This will help enhance daylighting at the intersection, improving sight lines for drivers, cyclists, and pedestrians.

It was also noted that the existing two-direction large arrow sign (W1-7) is installed only at the south side of Berkshire Street. It is recommended to install another two-direction large arrow sign (W1-7) at the north side of Berkshire Street. These recommendations are shown in **Exhibit 6**. Finally, the crosswalk markings will be restriped as part of the Berkshire Street resurfacing project, which is currently in progress.

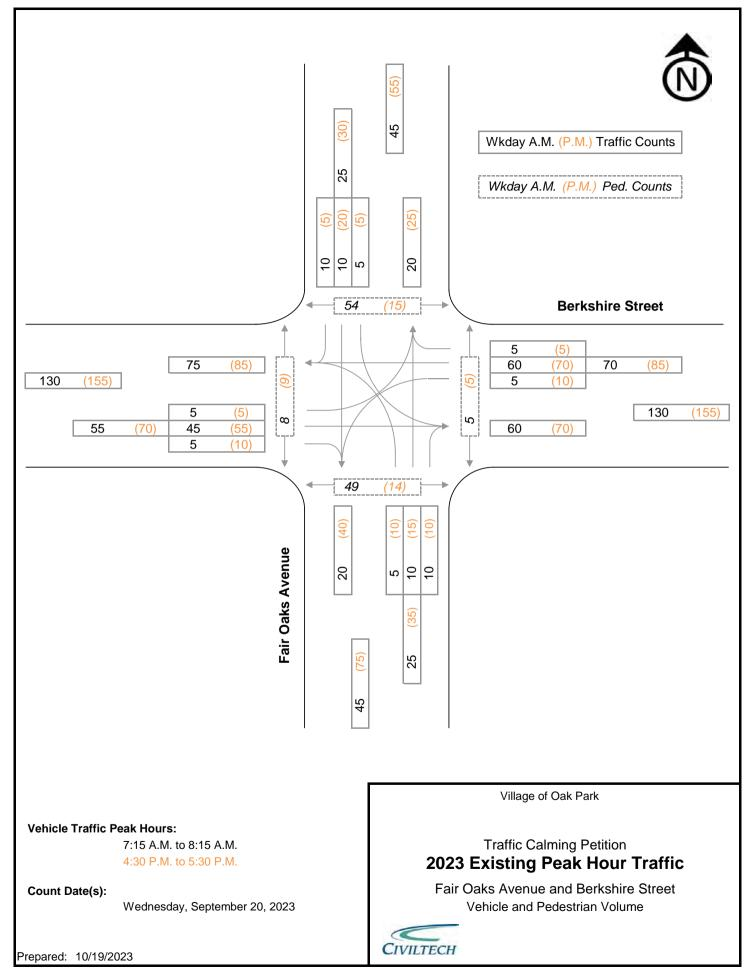
Measure	Maximum Number of Points	Traffic Calming Criteria Scoring Detail as approved by the Village Board of Trustees on November 6, 2017	Minimum possible Score	Berkshire Street and Fair Oaks Avenue
Crash History	20	<ul> <li>1-3 correctible crashes in a 3 year period = 5 points</li> <li>4-10 correctible crashes in a 3 year period = 10 points</li> <li>more than 10 correctible crashes in a 3 year period = 15 points</li> <li>any correctible crash involving injury to a pedestrian/cyclist = 5 points</li> </ul>	0 pts.	0 pts.
Vehicle Speed	20	85th percentile speed is not over the speed limit = 0 points 85th percentile speed is 1 mph over the speed limit = 4 points 85th percentile speed is 2 mph over the speed limit = 8 points 85th percentile speed is 3 mph over the speed limit = 12 points 85th percentile speed is 4 mph over the speed limit = 16 points 85th percentile speed is 5 mph or more over the speed limit = 20 points outlier excessive speeding = 5 points	0 pts.	12 pts.
Vehicle Volume	20	ADT < 750 = 0 points ADT = 751 - 1,350 = 5 points ADT = 1,351 - 1,950 = 10 points ADT = 1,951 - 2,550 = 15 points ADT > 2,550 = 20 points	0 pts.	0 pts.
Pedestrian Traffic Generators	15	Any school, park, library, church, CTA station 1 block (660 ft.) or less away = 5 points Any school, park, library, church, CTA station 1 to 2 blocks (1,320 ft.) away = 3 points Any school, park, library, church, CTA station more than 2 blocks away = 0 points	0 pts.	8 pts.
Bike Routes / Non-Bike Routes	10	Not identified as a proposed bike route/boulevard* = 3 points Identified as a Marked Shared Lane* = 6 points Identified as a Neighborhood Greenway, Dedicated Bike Lane, or Bike Boulevard* = 10 points * Per the VOP Bike Plan 2008 and 2015 VOP Bike Plan Addendum		3 pts.
Community Interest	15	Final Score = Base Score (+10 to +15 points) minus External Negative Support Score (-1 to -5 points) Exteral Negative Score is from responses from outside of the affected petition zone. $\frac{51\% \text{ petitions}}{51\% \text{ petitions}} \frac{75\% \text{ petitions}}{75\% \text{ petitions}}$ $\frac{51\% \text{ petitions}}{60\% \text{ 6}8\% \text{ = } 11} \frac{75\% \text{ - } 78\% \text{ = } 10 \text{ points}}{10 \text{ points}}$ $\frac{60\% \text{ - } 68\% \text{ = } 11}{78\% \text{ - } 86\% \text{ = } 12}$ $\frac{78\% \text{ - } 86\% \text{ = } 13}{78\% \text{ - } 95\% \text{ = } 14} \frac{91\% \text{ - } 90\% \text{ = } 13}{95\% \text{ - } 100\% \text{ = } 15}$	10 pts. (5 pts. with minimum petition score + maximum external negative support)	10 pts.
Maximum Score	100	Mininum score necessary to submit petition to the Transportation Commission for review and recommendation = 25 points (minimum required)	13 pts.	33 pts.

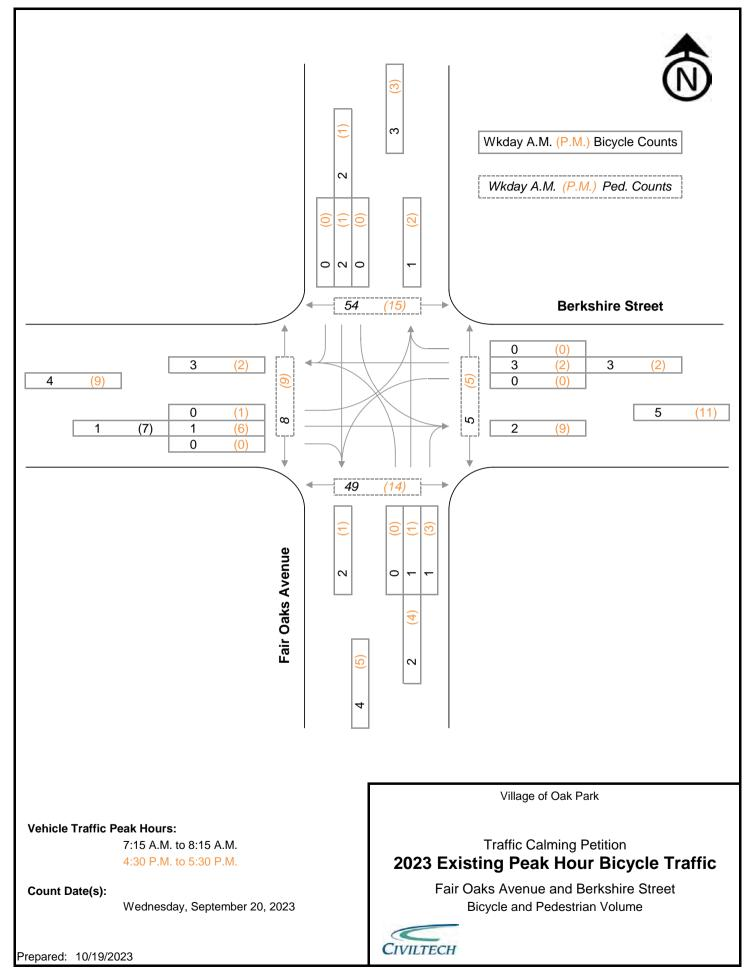




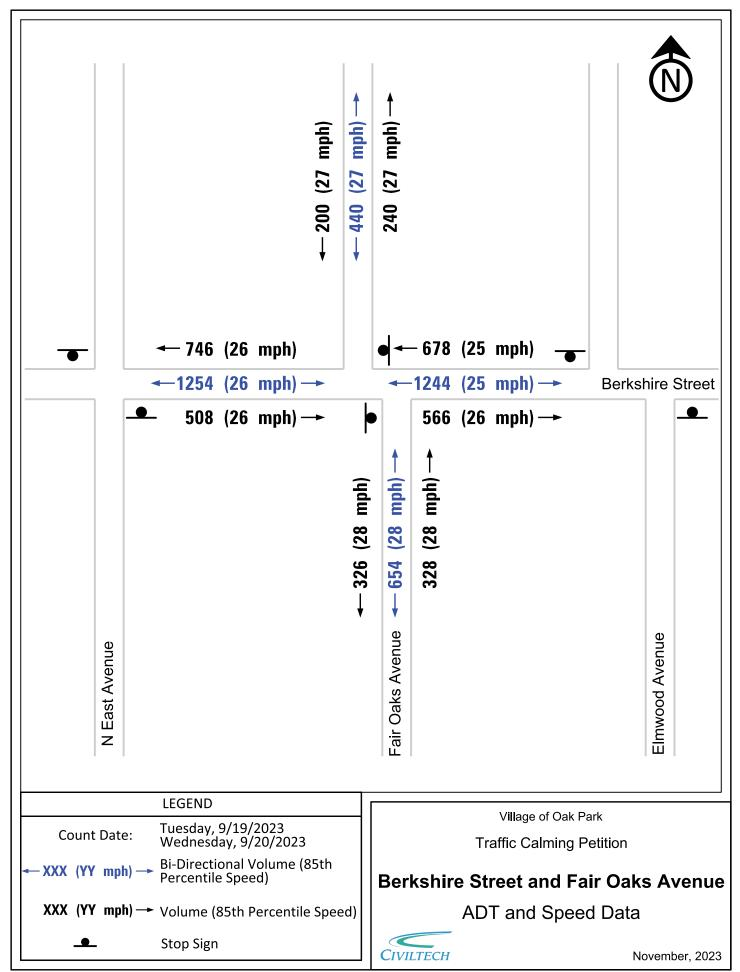


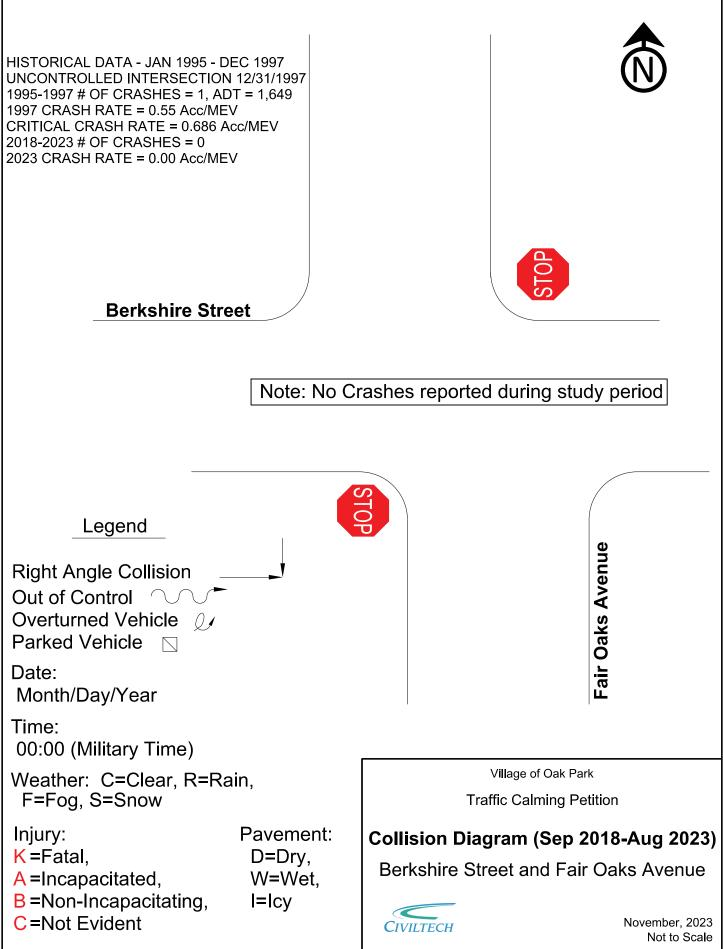






# **Exhibit 3b**





# Fair Oaks Avenue

Install W1-7 Two-Direction Large Arrow Sign




Trim tree to branch height of seven feet (7')

> Aerial Image does not reflect ADA ramp work and crosswalk striping implemented as part of 2023 resurfacing work



Existing Stop Sign to Remain

Existing Two-Direction Large Arrow Sign To Remain





# **Berkshire Street**

Village of Oak Park

Traffic Calming Petition

**Berkshire Street and Fair Oaks Avenue** 

**Proposed Conditions** 



November, 2023



# Berkshire Street and Fair Oaks Avenue

Trat	-		ed by the Transportation Commission to address
			ions for traffic calming / controls
	as approv		e Board of Trustees on November 6, 2017
		Who should pay	
Available Traffic Calming Measures	Not	for traffic calming	
	Bicycle Friendly	device (SSA = Special Service	Remarks
Levels 1 through 4 are sorted from least severe to most severe	(NBF)	Area = 100% funded	
		by petitioners)	
Level 1 - No Traffic Flow Changes			
Targeted Speed Enforcement		Village	
Speed Radar Trailer		Village	
Speed Feedback Sign		Village	
Centerline / Edgeline Lane Striping		Village	
Optical Speed Bars / Speed Reduction Markings		Village	
Signage		Village	
Speed Limit Signage		Village	
STOP / YIELD Signage		Village	Should not be used for speed control according to federal Manual on Uniform
Flashing Stop Signs		Village	
Speed Legend		Village	
Speed Limit Pavement Markings		Village	
High Visibility Crosswalks		Village	
Educational Community Involvement		Village	
Level 2 - Some Traffic Flow Changes			
Sign Turn Restrictions/Turn Movement Restrictions		Village	
Angled Parking		Village	
Parking Strategies		Village	
Textured Pavement		SSA	brick paver street for examp
Rumble Strip		Village	
Level 3 - Significant Traffic Flow Changes			
Neckdown / Bulbout	NBF	Village	to be designed and built as bicycle
Center Island Narrowing / Pedestrian Refuge		Village	
One-Lane and Two-Lane Chokers	NBF	Village	to be designed and built as bicycle
Rapid Rectangular Flashing Beacons		Village	
Chicane		Village	
Lateral Shift		Village	
Realigned Intersection		Village	
Medians & Partial Medians		Village	
Speed Hump		SSA	only on the 1200 North and 1150 So
Speed Table		SSA	only on the 1200 North and 1150 So
Level 4 - Street Closures			
Median Barrier		SSA	
Forced Turn Island		SSA	
One-Way and Two-Way Street Conversion		Village	
One-Way Couplet Conversions		Village	
	-	-	·

orm Traffic Control Devices
ample
ample
ample
ample cycle friendly
ycle friendly
ycle friendly
cycle friendly cycle friendly
ycle friendly
cycle friendly cycle friendly 0 South blocks
cycle friendly cycle friendly
cycle friendly cycle friendly 0 South blocks

# **APPENDIX A**

24-hr Traffic Data

### Project Berkshire/Humphrey Traffic Calming Petition Count Date 9/20/2023

## Total Vehicles (1-hour intervals)

Count Date	9/20/202	3																	
				Fa	air Oaks A	Avenue							B	erkshire	Street				
		North A	pproach			South A	pproach		Both		East A	pproach			West A	pproach		Both	Intersection
Start Time	Right	Thru	Left	Total	Right	Thru	Left	Total	Approaches	Right	Thru	Left	Total	Right	Thru	Left	Total	Approaches	Total
12:00 AM	0	0	0	0	0	0	0	0	0	0	0	0	0	0	0	0	0	0	0
1:00 AM	0	0	0	0	0	0	0	0	0	0	0	0	0	0	0	0	0	0	0
2:00 AM	0	0	0	0	0	0	0	0	0	0	0	0	0	0	0	0	0	0	0
3:00 AM	0	0	0	0	0	0	0	0	0	0	0	0	0	0	0	0	0	0	0
4:00 AM	0	0	0	0	0	0	0	0	0	0	0	0	0	0	0	0	0	0	0
5:00 AM	0	0	0	0	0	0	0	0	0	0	0	0	0	0	0	0	0	0	0
6:00 AM	0	0	0	0	0	0	0	0	0	0	0	0	0	0	0	0	0	0	0
7:00 AM	10	12	2	24	7	5	0	12	36	4	48	3	55	6	40	1	47	102	138
8:00 AM	2	15	1	18	2	12	2	16	34	1	52	11	64	4	29	2	35	99	133
9:00 AM	0	0	0	0	0	0	0	0	0	0	0	0	0	0	0	0	0	0	0
10:00 AM	0	0	0	0	0	0	0	0	0	0	0	0	0	0	0	0	0	0	0
11:00 AM	0	0	0	0	0	0	0	0	0	0	0	0	0	0	0	0	0	0	0
12:00 PM	0	0	0	0	0	0	0	0	0	0	0	0	0	0	0	0	0	0	0
1:00 PM	0	0	0	0	0	0	0	0	0	0	0	0	0	0	0	0	0	0	0
2:00 PM	1	7	2	10	7	8	1	16	26	2	33	7	42	4	21	1	26	68	94
3:00 PM	5	4	1	10	5	11	3	19	29	3	38	7	48	3	30	0	33	81	110
4:00 PM	5	13	2	20	6	16	5	27	47	3	75	9	87	9	50	5	64	151	198
5:00 PM	4	13	2	19	17	10	5	32	51	3	60	9	72	8	63	3	74	146	197
6:00 PM	0	0	0	0	0	0	0	0	0	0	0	0	0	0	0	0	0	0	0
7:00 PM	0	0	0	0	0	0	0	0	0	0	0	0	0	0	0	0	0	0	0
8:00 PM	0	0	0	0	0	0	0	0	0	0	0	0	0	0	0	0	0	0	0
9:00 PM	0	0	0	0	0	0	0	0	0	0	0	0	0	0	0	0	0	0	0
10:00 PM	0	0	0	0	0	0	0	0	0	0	0	0	0	0	0	0	0	0	0
11:00 PM	0	0	0	0	0	0	0	0	0	0	0	0	0	0	0	0	0	0	0
TOTAL	27	64 <u>24-Hour North Les</u>		101 Iffic Count 200	44	62	16	122	223	16	306	46	368	34	233	12	279	647	870

Traine count
200
300
700
600

Project	Berkshire/Humphrey Traffic Calming Petition	Total Vehicles (15-minute intervals)
Count Date	9/20/2023	

Count Date	9/20/2023 Fair Oaks Avenue									Berkshire Street										
				Fa	iir Oaks A								B	erksnire						
			pproach		<b>D</b> : 1 -		pproach		Both	<b>D</b> : 14		proach		<b>B</b> 1.1.1		pproach		Both	Intersection	Hour
itart Time	Right	Thru	Left	Total	Right	Thru	Left	Total	Approaches	Right	Thru	Left	Total	Right	Thru	Left	Total	Approaches	Total	Sums
12:00 AM	0	0	0	0	0	0	0	0	0	0	0	0	0	0	0	0	0	0	0	0
12:15 AM	0	0	0	0	0	0	0	0	0	0	0	0	0	0	0	0	0	0	0	0
12:30 AM	0	0	0	0	0	0	0	0	0	0	0	0	0	0	0	0	0	0	0	0
12:45 AM	0	0	0	0	0	0	0	0	0	0	0	0	0	0	0	0	0	0	0	0
1:00 AM	0	0	0	0	0	0	0	0	0	0	0	0	0	0	0	0	0	0	0	0
1:15 AM	0	0	0	0	0	0	0	0	0	0	0	0	0	0	0	0	0	0	0	0
1:30 AM	0	0	0	0	0	0	0	0	0	0	0	0	0	0	0	0	0	0	0	0
1:45 AM	0	0	0	0	0	0	0	0	0	0	0	0	0	0	0	0	0	0	0	0
2:00 AM	0	0	0	0	0	0	0	0	0	0	0	0	0	0	0	0	0	0	0	0
2:15 AM	0	0	0	0	0	0	0	0	0	0	0	0	0	0	0	0	0	0	0	0
2:30 AM	0	0	0	0	0	0	0	0	0	0	0	0	0	0	0	0	0	0	0	0
2:45 AM	0	0	0	0	0	0	0	0	0	0	0	0	0	0	0	0	0	0	0	0
3:00 AM	0	0	0	0	0	0	0	0	0	0	0	0	0	0	0	0	0	0	0	0
3:15 AM	0	0	0	0	0	0	0	0	0	0	0	0	0	0	0	0	0	0	0	0
3:30 AM	0	0	0	0	0	0	0	0	0	0	0	0	0	0	0	0	0	0	0	0
3:45 AM	0	0	0	0	0	0	0	0	0	0	0	0	0	0	0	0	0	0	0	0
4:00 AM	0	0	0	0	0	0	0	0	0	0	0	0	0	0	0	0	0	0	0	0
4:15 AM	0	0	0	0	0	0	0	0	0	0	0	0	0	0	0	0	0	0	0	0
4:30 AM	0	0	0	0	0	0	0	0	0	0	0	0	0	0	0	0	0	0	0	0
4:45 AM	0	0	0	0	0	0	0	0	0	0	0	0	0	0	0	0	0	0	0	0
5:00 AM	0	0	0	0	0	0	0	0	0	0	0	0	0	0	0	0	0	0	0	0
5:15 AM	0	0	0	0	0	0	0	0	0	0	0	0	0	0	0	0	0	0	0	0
5:30 AM	0	0	0	0	0	0	0	0	0	0	0	0	0	0	0	0	0	0	0	0
5:45 AM	0	0	0	0	0	0	0	0	0	0	0	0	0	0	0	0	0	0	0	0
6:00 AM	0	0	0	0	0	0	0	0	0	0	0	0	0	0	0	0	0	0	0	0
6:15 AM	0	0	0	0	0	0	0	0	0	0	0	0	0	0	0	0	0	0	0	22
6:30 AM	0	0	0	0	0	0	0	0	0	0	0	0	0	0	0	0	0	0	0	49
6:45 AM	0	0	0	0	0	0	0	0	0	0	0	0	0	0	0	0	0	0	0	84
7:00 AM	0	4	1	5	0	1	0	1	6	2	7	0	9	0	7	0	7	16	22	138
7:15 AM	0	2	0	2	0	1	0	1	3	0	13	0	13	4	7	0	11	24	27	160
7:30 AM	2	0	0	2	5	3	0	8	10	1	14	2	17	1	6	1	8	25	35	157
7:45 AM	8	6	1	15	2	0	0	2	17	1	14	1	16	1	20	0	21	37	54	159

Project	Berkshire/Humphrey Traffic Calming Petition	Total Vehicles (15-minute intervals)
Count Date	9/20/2023	

Count Date	9/20/202	5		Fa	air Oaks A	Avenue				Berkshire Street										
		North A	pproach			South A	pproach		Both		East Ap	proach			West A	pproach		Both	Intersection	Hour
Start Time	Right	Thru	Left	Total	Right	Thru	Left	Total	Approaches	Right	Thru	Left	Total	Right	Thru	Left	Total	Approaches	Total	Sums
8:00 AM	1	4	0	5	1	4	1	6	11	1	17	4	22	0	10	1	11	33	44	133
8:15 AM	0	3	1	4	0	0	1	1	5	0	11	1	12	1	6	0	7	19	24	89
8:30 AM	0	6	0	6	1	1	0	2	8	0	14	5	19	2	7	1	10	29	37	65
8:45 AM	1	2	0	3	0	7	0	7	10	0	10	1	11	1	6	0	7	18	28	28
9:00 AM	0	0	0	0	0	0	0	0	0	0	0	0	0	0	0	0	0	0	0	0
9:15 AM	0	0	0	0	0	0	0	0	0	0	0	0	0	0	0	0	0	0	0	0
9:30 AM	0	0	0	0	0	0	0	0	0	0	0	0	0	0	0	0	0	0	0	0
9:45 AM	0	0	0	0	0	0	0	0	0	0	0	0	0	0	0	0	0	0	0	0
10:00 AM	0	0	0	0	0	0	0	0	0	0	0	0	0	0	0	0	0	0	0	0
10:15 AM	0	0	0	0	0	0	0	0	0	0	0	0	0	0	0	0	0	0	0	0
10:30 AM	0	0	0	0	0	0	0	0	0	0	0	0	0	0	0	0	0	0	0	0
10:45 AM	0	0	0	0	0	0	0	0	0	0	0	0	0	0	0	0	0	0	0	0
11:00 AM	0	0	0	0	0	0	0	0	0	0	0	0	0	0	0	0	0	0	0	0
11:15 AM	0	0	0	0	0	0	0	0	0	0	0	0	0	0	0	0	0	0	0	0
11:30 AM	0	0	0	0	0	0	0	0	0	0	0	0	0	0	0	0	0	0	0	0
11:45 AM	0	0	0	0	0	0	0	0	0	0	0	0	0	0	0	0	0	0	0	0
12:00 PM	0	0	0	0	0	0	0	0	0	0	0	0	0	0	0	0	0	0	0	0
12:15 PM	0	0	0	0	0	0	0	0	0	0	0	0	0	0	0	0	0	0	0	0
12:30 PM	0	0	0	0	0	0	0	0	0	0	0	0	0	0	0	0	0	0	0	0
12:45 PM	0	0	0	0	0	0	0	0	0	0	0	0	0	0	0	0	0	0	0	0
1:00 PM	0	0	0	0	0	0	0	0	0	0	0	0	0	0	0	0	0	0	0	0
1:15 PM	0	0	0	0	0	0	0	0	0	0	0	0	0	0	0	0	0	0	0	24
1:30 PM	0	0	0	0	0	0	0	0	0	0	0	0	0	0	0	0	0	0	0	43
1:45 PM	0	0	0	0	0	0	0	0	0	0	0	0	0	0	0	0	0	0	0	74
2:00 PM	1	2	1	4	2	2	0	4	8	0	8	2	10	0	6	0	6	16	24	94
2:15 PM	0	1	1	2	1	1	0	2	4	1	5	2	8	2	5	0	7	15	19	88
2:30 PM	0	2	0	2	1	3	1	5	7	0	14	3	17	2	5	0	7	24	31	95
2:45 PM	0	2	0	2	3	2	0	5	7	1	6	0	7	0	5	1	6	13	20	92
3:00 PM	0	1	0	1	1	1	0	2	3	1	7	2	10	0	5	0	5	15	18	110
3:15 PM	2	0	0	2	0	4	1	5	7	0	8	2	10	1	8	0	9	19	26	140
3:30 PM	1	2	1	4	1	2	0	3	7	1	8	3	12	1	8	0	9	21	28	165
3:45 PM	2	1	0	3	3	4	2	9	12	1	15	0	16	1	9	0	10	26	38	192

Project	Berkshire/Humphrey Traffic Calming Petition	Total Vehicles (15-minute intervals)
Count Date	9/20/2023	

Count Date	9/20/202	5		Fa	air Oaks /	Avenue				Berkshire Street										
		North A	pproach				pproach		Both		East Ar	proach				pproach		Both	Intersection	Hour
Start Time	Right	Thru	Left	Total	Right	Thru	Left	Total	Approaches	Right	Thru	Left	Total	Right	Thru	Left	Total	Approaches	Total	Sums
4:00 PM	2	1	0	3	2	6	0	8	11	2	20	0	22	3	11	1	15	37	48	198
4:15 PM	2	3	0	5	2	2	0	4	9	1	20	4	25	3	14	0	17	42	51	198
4:30 PM	1	3	1	5	1	5	1	7	12	0	21	2	23	1	16	3	20	43	55	209
4:45 PM	0	6	1	7	1	3	4	8	15	0	14	3	17	2	9	1	12	29	44	203
5:00 PM	1	1	2	4	5	3	0	8	12	2	16	3	21	2	12	1	15	36	48	197
5:15 PM	1	8	0	9	3	3	3	9	18	1	18	1	20	5	17	2	24	44	62	149
5:30 PM	0	3	0	3	6	2	1	9	12	0	10	2	12	0	25	0	25	37	49	87
5:45 PM	2	1	0	3	3	2	1	6	9	0	16	3	19	1	9	0	10	29	38	38
6:00 PM	0	0	0	0	0	0	0	0	0	0	0	0	0	0	0	0	0	0	0	0
6:15 PM	0	0	0	0	0	0	0	0	0	0	0	0	0	0	0	0	0	0	0	0
6:30 PM	0	0	0	0	0	0	0	0	0	0	0	0	0	0	0	0	0	0	0	0
6:45 PM	0	0	0	0	0	0	0	0	0	0	0	0	0	0	0	0	0	0	0	0
7:00 PM	0	0	0	0	0	0	0	0	0	0	0	0	0	0	0	0	0	0	0	0
7:15 PM	0	0	0	0	0	0	0	0	0	0	0	0	0	0	0	0	0	0	0	0
7:30 PM	0	0	0	0	0	0	0	0	0	0	0	0	0	0	0	0	0	0	0	0
7:45 PM	0	0	0	0	0	0	0	0	0	0	0	0	0	0	0	0	0	0	0	0
8:00 PM	0	0	0	0	0	0	0	0	0	0	0	0	0	0	0	0	0	0	0	0
8:15 PM	0	0	0	0	0	0	0	0	0	0	0	0	0	0	0	0	0	0	0	0
8:30 PM	0	0	0	0	0	0	0	0	0	0	0	0	0	0	0	0	0	0	0	0
8:45 PM	0	0	0	0	0	0	0	0	0	0	0	0	0	0	0	0	0	0	0	0
9:00 PM	0	0	0	0	0	0	0	0	0	0	0	0	0	0	0	0	0	0	0	0
9:15 PM	0	0	0	0	0	0	0	0	0	0	0	0	0	0	0	0	0	0	0	0
9:30 PM	0	0	0	0	0	0	0	0	0	0	0	0	0	0	0	0	0	0	0	0
9:45 PM	0	0	0	0	0	0	0	0	0	0	0	0	0	0	0	0	0	0	0	0
10:00 PM	0	0	0	0	0	0	0	0	0	0	0	0	0	0	0	0	0	0	0	0
10:15 PM	0	0	0	0	0	0	0	0	0	0	0	0	0	0	0	0	0	0	0	0
10:30 PM	0	0	0	0	0	0	0	0	0	0	0	0	0	0	0	0	0	0	0	0
10:45 PM	0	0	0	0	0	0	0	0	0	0	0	0	0	0	0	0	0	0	0	0
11:00 PM	0	0	0	0	0	0	0	0	0	0	0	0	0	0	0	0	0	0	0	0
11:15 PM	0	0	0	0	0	0	0	0	0	0	0	0	0	0	0	0	0	0	0	
11:30 PM	0	0	0	0	0	0	0	0	0	0	0	0	0	0	0	0	0	0	0	
11:45 PM TOTAL	0 27	0 64	0 10	0 101	0 44	0 62	0 16	0 122	0 223	0 16	0 <b>306</b>	0 46	0 368	0 <b>34</b>	0 233	0 12	0 279	0 647	0 870	

Project	Berkshire/Humphrey Traffic Calming Petition	Total Vehicles (15-minute intervals)
Count Date	9/20/2023	

				Fa	ir Oaks A	venue							В	erkshire	Street					
		North A	pproach			South A	pproach		Both		East Ap	proach	ch			West Approach			Intersection	Hour
Start Time	Right Thru Left Total Right Thru Left Total A								Approaches	Right	Thru	Left	Total	Right	Thru	Left	Total	Approaches	Total	Sums

		North A	pproach			South A	pproach		Both	East Approach					West A	pproach		Both	Intersection
	Right	Thru	Left	Total	Right	Thru	Left	Total	Approaches	Right	Thru	Left	Total	Right	Thru	Left	Total	Approaches	Total
7:15 AM	11	12	1	24	8	8	1	17	41	3	58	7	68	6	43	2	51	119	160
Percent Trucks	0.0%	8.3%	0.0%	4.2%	12.5%	0.0%	0.0%	5.9%	4.9%	0.0%	0.0%	0.0%	0.0%	0.0%	4.7%	0.0%	3.9%	1.7%	2.5%

Intersection Peak Hour Factor =

0.91

Evening Peak Ho	our																		
		North A	pproach			South A	pproach		Both		East Ap	oproach			West A	pproach		Both	Intersection
	Right	Thru	Left	Total	Right	Thru	Left	Total	Approaches	Right	Thru	Left	Total	Right	Thru	Left	Total	Approaches	Total
4:30 PM	3	18	4	25	10	14	8	32	57	3	69	9	81	10	54	7	71	152	209
Percent Trucks	0.0%	0.0%	0.0%	0.0%	0.0%	0.0%	0.0%	0.0%	0.0%	0.0%	0.0%	0.0%	0.0%	0.0%	1.9%	0.0%	1.4%	0.7%	0.5%

Intersection Peak Hour Factor =

0.84

#### Berkshire/Humphrey Traffic Calming Petition Project Count Date 9/20/2023

## Total Trucks (1-hour intervals)

Count Date	9/20/2023	3			· • •										<u>.</u>				
				Fa	air Oaks /								В	erkshire					
			pproach				pproach		Both		•	oproach				pproach		Both	Intersection
Start Time	Right	Thru	Left	Total	Right	Thru	Left	Total	Approaches	Right	Thru	Left	Total	Right	Thru	Left	Total	Approaches	Total
12:00 AM	0	0	0	0	0	0	0	0	0	0	0	0	0	0	0	0	0	0	0
1:00 AM	0	0	0	0	0	0	0	0	0	0	0	0	0	0	0	0	0	0	0
2:00 AM	0	0	0	0	0	0	0	0	0	0	0	0	0	0	0	0	0	0	0
3:00 AM	0	0	0	0	0	0	0	0	0	0	0	0	0	0	0	0	0	0	0
4:00 AM	0	0	0	0	0	0	0	0	0	0	0	0	0	0	0	0	0	0	0
5:00 AM	0	0	0	0	0	0	0	0	0	0	0	0	0	0	0	0	0	0	0
6:00 AM	0	0	0	0	0	0	0	0	0	0	0	0	0	0	0	0	0	0	0
7:00 AM	0	0	1	1	1	0	0	1	2	0	0	0	0	0	2	0	2	2	4
8:00 AM	0	1	0	1	0	0	0	0	1	0	0	0	0	0	1	0	1	1	2
9:00 AM	0	0	0	0	0	0	0	0	0	0	0	0	0	0	0	0	0	0	0
10:00 AM	0	0	0	0	0	0	0	0	0	0	0	0	0	0	0	0	0	0	0
11:00 AM	0	0	0	0	0	0	0	0	0	0	0	0	0	0	0	0	0	0	0
12:00 PM	0	0	0	0	0	0	0	0	0	0	0	0	0	0	0	0	0	0	0
1:00 PM	0	0	0	0	0	0	0	0	0	0	0	0	0	0	0	0	0	0	0
2:00 PM	0	0	1	1	0	2	1	3	4	0	1	1	2	1	2	0	3	5	9
3:00 PM	0	0	0	0	0	0	1	1	1	0	3	0	3	0	1	0	1	4	5
4:00 PM	0	0	0	0	0	0	0	0	0	0	0	0	0	0	1	0	1	1	1
5:00 PM	0	0	0	0	0	0	0	0	0	0	0	0	0	0	0	0	0	0	0
6:00 PM	0	0	0	0	0	0	0	0	0	0	0	0	0	0	0	0	0	0	0
7:00 PM	0	0	0	0	0	0	0	0	0	0	0	0	0	0	0	0	0	0	0
8:00 PM	0	0	0	0	0	0	0	0	0	0	0	0	0	0	0	0	0	0	0
9:00 PM	0	0	0	0	0	0	0	0	0	0	0	0	0	0	0	0	0	0	0
10:00 PM	0	0	0	0	0	0	0	0	0	0	0	0	0	0	0	0	0	0	0
11:00 PM	0	0	0	0	0	0	0	0	0	0	0	0	0	0	0	0	0	0	0
TOTAL	0	1	2	3	1	2	2	5	8	0	4	1	5	1	7	0	8	13	21

24-Hour Truck Traffic Count

-

-

-

North Leg -South Leg East Leg

West Leg

Project Berkshire/Humphrey Traffic Calming Petition Count Date 9/20/2023

### Total Trucks (15-minute intervals)

Count Date	9/20/202	3		Fa	air Oaks /	Avenue							В	erkshire	Street					
		North A	pproach				pproach		Both		Fast A	oproach				pproach		Both	Intersection	Hour
Start Time	Right	Thru	Left	Total	Right	Thru	Left	Total	Approaches	Right	Thru	Left	Total	Right	Thru	Left	Total	Approaches	Total	Sums
12:00 AM	0	0	0	0	0	0	0	0	0	0	0	0	0	0	0	0	0	0	0	0
12:15 AM	0	0	0	0	0	0	0	0	0	0	0	0	0	0	0	0	0	0	0	0
12:30 AM	0	0	0	0	0	0	0	0	0	0	0	0	0	0	0	0	0	0	0	0
12:45 AM	0	0	0	0	0	0	0	0	0	0	0	0	0	0	0	0	0	0	0	0
1:00 AM	0	0	0	0	0	0	0	0	0	0	0	0	0	0	0	0	0	0	0	0
1:15 AM	0	0	0	0	0	0	0	0	0	0	0	0	0	0	0	0	0	0	0	0
1:30 AM	0	0	0	0	0	0	0	0	0	0	0	0	0	0	0	0	0	0	0	0
1:45 AM	0	0	0	0	0	0	0	0	0	0	0	0	0	0	0	0	0	0	0	0
2:00 AM	0	0	0	0	0	0	0	0	0	0	0	0	0	0	0	0	0	0	0	0
2:15 AM	0	0	0	0	0	0	0	0	0	0	0	0	0	0	0	0	0	0	0	0
2:30 AM	0	0	0	0	0	0	0	0	0	0	0	0	0	0	0	0	0	0	0	0
2:45 AM	0	0	0	0	0	0	0	0	0	0	0	0	0	0	0	0	0	0	0	0
3:00 AM	0	0	0	0	0	0	0	0	0	0	0	0	0	0	0	0	0	0	0	0
3:15 AM	0	0	0	0	0	0	0	0	0	0	0	0	0	0	0	0	0	0	0	0
3:30 AM	0	0	0	0	0	0	0	0	0	0	0	0	0	0	0	0	0	0	0	0
3:45 AM	0	0	0	0	0	0	0	0	0	0	0	0	0	0	0	0	0	0	0	0
4:00 AM	0	0	0	0	0	0	0	0	0	0	0	0	0	0	0	0	0	0	0	0
4:15 AM	0	0	0	0	0	0	0	0	0	0	0	0	0	0	0	0	0	0	0	0
4:30 AM	0	0	0	0	0	0	0	0	0	0	0	0	0	0	0	0	0	0	0	0
4:45 AM	0	0	0	0	0	0	0	0	0	0	0	0	0	0	0	0	0	0	0	0
5:00 AM	0	0	0	0	0	0	0	0	0	0	0	0	0	0	0	0	0	0	0	0
5:15 AM	0	0	0	0	0	0	0	0	0	0	0	0	0	0	0	0	0	0	0	0
5:30 AM	0	0	0	0	0	0	0	0	0	0	0	0	0	0	0	0	0	0	0	0
5:45 AM	0	0	0	0	0	0	0	0	0	0	0	0	0	0	0	0	0	0	0	0
6:00 AM	0	0	0	0	0	0	0	0	0	0	0	0	0	0	0	0	0	0	0	0
6:15 AM	0	0	0	0	0	0	0	0	0	0	0	0	0	0	0	0	0	0	0	1
6:30 AM	0	0	0	0	0	0	0	0	0	0	0	0	0	0	0	0	0	0	0	3
6:45 AM	0	0	0	0	0	0	0	0	0	0	0	0	0	0	0	0	0	0	0	3
7:00 AM	0	0	1	1	0	0	0	0	1	0	0	0	0	0	0	0	0	0	1	4
7:15 AM	0	0	0	0	0	0	0	0	0	0	0	0	0	0	2	0	2	2	2	4
7:30 AM	0	0	0	0	0	0	0	0	0	0	0	0	0	0	0	0	0	0	0	2
7:45 AM	0	0	0	0	1	0	0	1	1	0	0	0	0	0	0	0	0	0	1	3

Project Berkshire/Humphrey Traffic Calming Petition Count Date 9/20/2023

### Total Trucks (15-minute intervals)

Count Date	9/20/202	3		Fa	air Oaks /	Avenue							В	erkshire	Street					
		North A	pproach				pproach		Both		East A	proach				pproach		Both	Intersection	Hour
Start Time	Right	Thru	Left	Total	Right	Thru	Left	Total	Approaches	Right	Thru	Left	Total	Right	Thru	Left	Total	Approaches	Total	Sums
8:00 AM	0	1	0	1	0	0	0	0	1	0	0	0	0	0	0	0	0	0	1	2
8:15 AM	0	0	0	0	0	0	0	0	0	0	0	0	0	0	0	0	0	0	0	1
8:30 AM	0	0	0	0	0	0	0	0	0	0	0	0	0	0	1	0	1	1	1	1
8:45 AM	0	0	0	0	0	0	0	0	0	0	0	0	0	0	0	0	0	0	0	0
9:00 AM	0	0	0	0	0	0	0	0	0	0	0	0	0	0	0	0	0	0	0	0
9:15 AM	0	0	0	0	0	0	0	0	0	0	0	0	0	0	0	0	0	0	0	0
9:30 AM	0	0	0	0	0	0	0	0	0	0	0	0	0	0	0	0	0	0	0	0
9:45 AM	0	0	0	0	0	0	0	0	0	0	0	0	0	0	0	0	0	0	0	0
10:00 AM	0	0	0	0	0	0	0	0	0	0	0	0	0	0	0	0	0	0	0	0
10:15 AM	0	0	0	0	0	0	0	0	0	0	0	0	0	0	0	0	0	0	0	0
10:30 AM	0	0	0	0	0	0	0	0	0	0	0	0	0	0	0	0	0	0	0	0
10:45 AM	0	0	0	0	0	0	0	0	0	0	0	0	0	0	0	0	0	0	0	0
11:00 AM	0	0	0	0	0	0	0	0	0	0	0	0	0	0	0	0	0	0	0	0
11:15 AM	0	0	0	0	0	0	0	0	0	0	0	0	0	0	0	0	0	0	0	0
11:30 AM	0	0	0	0	0	0	0	0	0	0	0	0	0	0	0	0	0	0	0	0
11:45 AM	0	0	0	0	0	0	0	0	0	0	0	0	0	0	0	0	0	0	0	0
12:00 PM	0	0	0	0	0	0	0	0	0	0	0	0	0	0	0	0	0	0	0	0
12:15 PM	0	0	0	0	0	0	0	0	0	0	0	0	0	0	0	0	0	0	0	0
12:30 PM	0	0	0	0	0	0	0	0	0	0	0	0	0	0	0	0	0	0	0	0
12:45 PM	0	0	0	0	0	0	0	0	0	0	0	0	0	0	0	0	0	0	0	0
1:00 PM	0	0	0	0	0	0	0	0	0	0	0	0	0	0	0	0	0	0	0	0
1:15 PM	0	0	0	0	0	0	0	0	0	0	0	0	0	0	0	0	0	0	0	2
1:30 PM	0	0	0	0	0	0	0	0	0	0	0	0	0	0	0	0	0	0	0	3
1:45 PM	0	0	0	0	0	0	0	0	0	0	0	0	0	0	0	0	0	0	0	7
2:00 PM	0	0	0	0	0	0	0	0	0	0	0	1	1	0	1	0	1	2	2	9
2:15 PM	0	0	1	1	0	0	0	0	1	0	0	0	0	0	0	0	0	0	1	7
2:30 PM	0	0	0	0	0	1	1	2	2	0	1	0	1	1	0	0	1	2	4	8
2:45 PM	0	0	0	0	0	1	0	1	1	0	0	0	0	0	1	0	1	1	2	5
3:00 PM	0	0	0	0	0	0	0	0	0	0	0	0	0	0	0	0	0	0	0	5
3:15 PM	0	0	0	0	0	0	1	1	1	0	1	0	1	0	0	0	0	1	2	5
3:30 PM	0	0	0	0	0	0	0	0	0	0	1	0	1	0	0	0	0	1	1	3
3:45 PM	0	0	0	0	0	0	0	0	0	0	1	0	1	0	1	0	1	2	2	3

Project Berkshire/Humphrey Traffic Calming Petition

### Total Trucks (15-minute intervals)

Count Date	9/20/202	3																		
				Fa	air Oaks /	Avenue							B	erkshire	Street					
		North A	pproach			South A	pproach		Both		East A	oproach			West A	pproach		Both	Intersection	Hour
Start Time	Right	Thru	Left	Total	Right	Thru	Left	Total	Approaches	Right	Thru	Left	Total	Right	Thru	Left	Total	Approaches	Total	Sums
4:00 PM	0	0	0	0	0	0	0	0	0	0	0	0	0	0	0	0	0	0	0	1
4:15 PM	0	0	0	0	0	0	0	0	0	0	0	0	0	0	0	0	0	0	0	1
4:30 PM	0	0	0	0	0	0	0	0	0	0	0	0	0	0	1	0	1	1	1	1
4:45 PM	0	0	0	0	0	0	0	0	0	0	0	0	0	0	0	0	0	0	0	0
5:00 PM	0	0	0	0	0	0	0	0	0	0	0	0	0	0	0	0	0	0	0	0
5:15 PM	0	0	0	0	0	0	0	0	0	0	0	0	0	0	0	0	0	0	0	0
5:30 PM	0	0	0	0	0	0	0	0	0	0	0	0	0	0	0	0	0	0	0	0
5:45 PM	0	0	0	0	0	0	0	0	0	0	0	0	0	0	0	0	0	0	0	0
6:00 PM	0	0	0	0	0	0	0	0	0	0	0	0	0	0	0	0	0	0	0	0
6:15 PM	0	0	0	0	0	0	0	0	0	0	0	0	0	0	0	0	0	0	0	0
6:30 PM	0	0	0	0	0	0	0	0	0	0	0	0	0	0	0	0	0	0	0	0
6:45 PM	0	0	0	0	0	0	0	0	0	0	0	0	0	0	0	0	0	0	0	0
7:00 PM	0	0	0	0	0	0	0	0	0	0	0	0	0	0	0	0	0	0	0	0
7:15 PM	0	0	0	0	0	0	0	0	0	0	0	0	0	0	0	0	0	0	0	0
7:30 PM	0	0	0	0	0	0	0	0	0	0	0	0	0	0	0	0	0	0	0	0
7:45 PM	0	0	0	0	0	0	0	0	0	0	0	0	0	0	0	0	0	0	0	0
8:00 PM	0	0	0	0	0	0	0	0	0	0	0	0	0	0	0	0	0	0	0	0
8:15 PM	0	0	0	0	0	0	0	0	0	0	0	0	0	0	0	0	0	0	0	0
8:30 PM	0	0	0	0	0	0	0	0	0	0	0	0	0	0	0	0	0	0	0	0
8:45 PM	0	0	0	0	0	0	0	0	0	0	0	0	0	0	0	0	0	0	0	0
9:00 PM	0	0	0	0	0	0	0	0	0	0	0	0	0	0	0	0	0	0	0	0
9:15 PM	0	0	0	0	0	0	0	0	0	0	0	0	0	0	0	0	0	0	0	0
9:30 PM	0	0	0	0	0	0	0	0	0	0	0	0	0	0	0	0	0	0	0	0
9:45 PM	0	0	0	0	0	0	0	0	0	0	0	0	0	0	0	0	0	0	0	0
10:00 PM	0	0	0	0	0	0	0	0	0	0	0	0	0	0	0	0	0	0	0	0
10:15 PM	0	0	0	0	0	0	0	0	0	0	0	0	0	0	0	0	0	0	0	0
10:30 PM	0	0	0	0	0	0	0	0	0	0	0	0	0	0	0	0	0	0	0	0
10:45 PM	0	0	0	0	0	0	0	0	0	0	0	0	0	0	0	0	0	0	0	0
11:00 PM	0	0	0	0	0	0	0	0	0	0	0	0	0	0	0	0	0	0	0	0
11:15 PM	0	0	0	0	0	0	0	0	0	0	0	0	0	0	0	0	0	0	0	
11:30 PM	0	0	0	0	0	0	0	0	0	0	0	0	0	0	0	0	0	0	0	
11:45 PM	0	0	0	0	0	0	0	0	0	0	0	0	0	0	0	0	0	0	0	
TOTAL	0	1	2	3	1	2	2	5	8	0	4	1	5	1	7	0	8	13	21	

 Project
 Berkshire/Humphrey Traffic Calming Petition
 Total Trucks (15-minute intervals)

 Count Date
 9/20/2023

				Fa	air Oaks A	venue							В	erkshire	Street					
		North A	pproach			South Ap	pproach		Both		East Ap	proach			West A	pproach		Both	Intersection	Hour
Start Time	Right	Thru	Left	Total	Right	Thru	Left	Total	Approaches	Right	Thru	Left	Total	Right	Thru	Left	Total	Approaches	Total	Sums

### Morning Peak Hour

		North A	pproach			South A	pproach		Both		East Ap	oproach			West A	pproach		Both	Intersection
	Right	Thru	Left	Total	Right	Thru	Left	Total	Approaches	Right	Thru	Left	Total	Right	Thru	Left	Total	Approaches	Total
7:15 AM	0	1	0	1	1	0	0	1	2	0	0	0	0	0	2	0	2	2	4
7:15 AM	0	1	0	1	1	0	0	1	2	2 0	0	0	0	0	2	0	2	2	4

### **Evening Peak Hour**

		North A	pproach			South A	pproach		Both		East Ap	proach			West A	pproach		Both	Intersection
	Right	Thru	Left	Total	Right	Thru	Left	Total	Approaches	Right	Thru	Left	Total	Right	Thru	Left	Total	Approaches	Total
4:30 PM	0	0	0	0	0	0	0	0	0	0	0	0	0	0	1	0	1	1	1

# Project Berkshire/Humphrey Traffic Calming Petition

### Peds + Bikes in Crosswalks (1-hour intervals)

Count Date	9/20/2023												
			Fair Oak	s Avenue					Berkshi	re Street			
		Across North Le	g		Across South Le	g		Across East Leg	3		Across West Le	g	Intersection
Start Time	EB	WB	Total	EB	WB	Total	NB	SB	Total	NB	SB	Total	Total
12:00 AM	0	0	0	0	0	0	0	0	0	0	0	0	0
1:00 AM	0	0	0	0	0	0	0	0	0	0	0	0	0
2:00 AM	0	0	0	0	0	0	0	0	0	0	0	0	0
3:00 AM	0	0	0	0	0	0	0	0	0	0	0	0	0
4:00 AM	0	0	0	0	0	0	0	0	0	0	0	0	0
5:00 AM	0	0	0	0	0	0	0	0	0	0	0	0	0
6:00 AM	0	0	0	0	0	0	0	0	0	0	0	0	0
7:00 AM	20	25	45	8	33	41	6	0	6	0	2	2	94
8:00 AM	18	24	42	18	5	23	2	4	6	3	11	14	85
9:00 AM	0	0	0	0	0	0	0	0	0	0	0	0	0
10:00 AM	0	0	0	0	0	0	0	0	0	0	0	0	0
11:00 AM	0	0	0	0	0	0	0	0	0	0	0	0	0
12:00 PM	0	0	0	0	0	0	0	0	0	0	0	0	0
1:00 PM	0	0	0	0	0	0	0	0	0	0	0	0	0
2:00 PM	19	16	35	17	9	26	4	0	4	7	4	11	76
3:00 PM	15	4	19	7	15	22	3	2	5	6	2	8	54
4:00 PM	4	7	11	6	9	15	3	3	6	2	0	2	34
5:00 PM	14	8	22	11	8	19	1	2	3	9	4	13	57
6:00 PM	0	0	0	0	0	0	0	0	0	0	0	0	0
7:00 PM	0	0	0	0	0	0	0	0	0	0	0	0	0
8:00 PM	0	0	0	0	0	0	0	0	0	0	0	0	0
9:00 PM	0	0	0	0	0	0	0	0	0	0	0	0	0
10:00 PM	0	0	0	0	0	0	0	0	0	0	0	0	0
11:00 PM	0	0	0	0	0	0	0	0	0	0	0	0	0
TOTAL	90	84	174	67	79	146	19	11	30	27	23	50	400

•	Berkshire/Hum 9/20/2023	phrey Traffic Cal	ming Petition		Peds + Bikes	in Crosswalk	S		Subtitle or Limit	ts:		Client: Project #:	Village of Oak P 3758	ark
			Fair Oak	s Avenue					Berkshi	re Street				
		Across North Leg	g		Across South Le	g		Across East Leg	:		Across West L	eg	Intersection	Hour
Start Time	EB	WB	Total	EB	WB	Total	NB	SB	Total	NB	SB	Total	Total	Sums
12:00 AM	0	0	0	0	0	0	0	0	0	0	0	0	0	0
12:15 AM	0	0	0	0	0	0	0	0	0	0	0	0	0	0
12:30 AM	0	0	0	0	0	0	0	0	0	0	0	0	0	0
12:45 AM	0	0	0	0	0	0	0	0	0	0	0	0	0	0
1:00 AM	0	0	0	0	0	0	0	0	0	0	0	0	0	0
1:15 AM	0	0	0	0	0	0	0	0	0	0	0	0	0	0
1:30 AM	0	0	0	0	0	0	0	0	0	0	0	0	0	0
1:45 AM	0	0	0	0	0	0	0	0	0	0	0	0	0	0
2:00 AM	0	0	0	0	0	0	0	0	0	0	0	0	0	0
2:15 AM	0	0	0	0	0	0	0	0	0	0	0	0	0	0
2:30 AM	0	0	0	0	0	0	0	0	0	0	0	0	0	0
2:45 AM	0	0	0	0	0	0	0	0	0	0	0	0	0	0
3:00 AM	0	0	0	0	0	0	0	0	0	0	0	0	0	0
3:15 AM	0	0	0	0	0	0	0	0	0	0	0	0	0	0
3:30 AM	0	0	0	0	0	0	0	0	0	0	0	0	0	0
3:45 AM	0	0	0	0	0	0	0	0	0	0	0	0	0	0
4:00 AM	0	0	0	0	0	0	0	0	0	0	0	0	0	0
4:15 AM	0	0	0	0	0	0	0	0	0	0	0	0	0	0
4:30 AM	0	0	0	0	0	0	0	0	0	0	0	0	0	0
4:45 AM	0	0	0	0	0	0	0	0	0	0	0	0	0	0
5:00 AM	0	0	0	0	0	0	0	0	0	0	0	0	0	0
5:15 AM	0	0	0	0	0	0	0	0	0	0	0	0	0	0
5:30 AM	0	0	0	0	0	0	0	0	0	0	0	0	0	0
5:45 AM	0	0	0	0	0	0	0	0	0	0	0	0	0	0
6:00 AM	0	0	0	0	0	0	0	0	0	0	0	0	0	0
6:15 AM	0	0	0	0	0	0	0	0	0	0	0	0	0	13
6:30 AM	0	0	0	0	0	0	0	0	0	0	0	0	0	22
6:45 AM	0	0	0	0	0	0	0	0	0	0	0	0	0	38

•	Berkshire/Hum 9/20/2023	nphrey Traffic Cal	Iming Petition		Peds + Bikes	in Crosswalk	S		Subtitle or Limit	ts:		Client: Project #:	Village of Oak P 3758	ark
			Fair Oak	s Avenue					Berkshi	re Street				
		Across North Le	g		Across South Le	g		Across East Leg	B		Across West I	-eg	Intersection	Hour
Start Time	EB	WB	Total	EB	WB	Total	NB	SB	Total	NB	SB	Total	Total	Sums
7:00 AM	0	6	6	0	5	5	2	0	2	0	0	0	13	94
7:15 AM	4	1	5	1	2	3	1	0	1	0	0	0	9	116
7:30 AM	2	7	9	1	4	5	1	0	1	0	1	1	16	131
7:45 AM	14	11	25	6	22	28	2	0	2	0	1	1	56	135
8:00 AM	4	11	15	10	3	13	0	1	1	1	5	6	35	85
8:15 AM	7	5	12	7	1	8	0	2	2	0	2	2	24	50
8:30 AM	5	7	12	1	1	2	2	1	3	0	3	3	20	26
8:45 AM	2	1	3	0	0	0	0	0	0	2	1	3	6	6
9:00 AM	0	0	0	0	0	0	0	0	0	0	0	0	0	0
9:15 AM	0	0	0	0	0	0	0	0	0	0	0	0	0	0
9:30 AM	0	0	0	0	0	0	0	0	0	0	0	0	0	0
9:45 AM	0	0	0	0	0	0	0	0	0	0	0	0	0	0
10:00 AM	0	0	0	0	0	0	0	0	0	0	0	0	0	0
10:15 AM	0	0	0	0	0	0	0	0	0	0	0	0	0	0
10:30 AM	0	0	0	0	0	0	0	0	0	0	0	0	0	0
10:45 AM	0	0	0	0	0	0	0	0	0	0	0	0	0	0
11:00 AM	0	0	0	0	0	0	0	0	0	0	0	0	0	0
11:15 AM	0	0	0	0	0	0	0	0	0	0	0	0	0	0
11:30 AM	0	0	0	0	0	0	0	0	0	0	0	0	0	0
11:45 AM	0	0	0	0	0	0	0	0	0	0	0	0	0	0
12:00 PM	0	0	0	0	0	0	0	0	0	0	0	0	0	0
12:15 PM	0	0	0	0	0	0	0	0	0	0	0	0	0	0
12:30 PM	0	0	0	0	0	0	0	0	0	0	0	0	0	0
12:45 PM	0	0	0	0	0	0	0	0	0	0	0	0	0	0
1:00 PM	0	0	0	0	0	0	0	0	0	0	0	0	0	0
1:15 PM	0	0	0	0	0	0	0	0	0	0	0	0	0	14
1:30 PM	0	0	0	0	0	0	0	0	0	0	0	0	0	33
1:45 PM	0	0	0	0	0	0	0	0	0	0	0	0	0	61
2:00 PM	5	2	7	0	2	2	2	0	2	0	3	3	14	76
2:15 PM	5	2	7	1	6	7	2	0	2	2	1	3	19	76
2:30 PM	7	6	13	10	0	10	0	0	0	5	0	5	28	70
2:45 PM	2	6	8	6	1	7	0	0	0	0	0	0	15	50

	Berkshire/Hum 9/20/2023	phrey Traffic Cal	Iming Petition		Peds + Bikes	in Crosswalk	S		Subtitle or Limit	ts:		Client: Project #:	Village of Oak P 3758	ark
			Fair Oak	s Avenue					Berkshi	re Street				
		Across North Le	g		Across South Le	g		Across East Leg	5		Across West L	eg	Intersection	Hour
Start Time	EB	WB	Total	EB	WB	Total	NB	SB	Total	NB	SB	Total	Total	Sums
3:00 PM	3	2	5	1	5	6	1	1	2	1	0	1	14	54
3:15 PM	6	0	6	2	1	3	1	1	2	2	0	2	13	48
3:30 PM	5	0	5	2	1	3	0	0	0	0	0	0	8	47
3:45 PM	1	2	3	2	8	10	1	0	1	3	2	5	19	49
4:00 PM	0	4	4	1	1	2	0	1	1	1	0	1	8	34
4:15 PM	1	2	3	1	6	7	1	1	2	0	0	0	12	41
4:30 PM	3	1	4	2	0	2	2	1	3	1	0	1	10	43
4:45 PM	0	0	0	2	2	4	0	0	0	0	0	0	4	47
5:00 PM	4	3	7	1	2	3	0	0	0	5	0	5	15	57
5:15 PM	3	1	4	2	3	5	1	1	2	2	1	3	14	42
5:30 PM	4	1	5	2	2	4	0	0	0	2	3	5	14	28
5:45 PM	3	3	6	6	1	7	0	1	1	0	0	0	14	14
6:00 PM	0	0	0	0	0	0	0	0	0	0	0	0	0	0
6:15 PM	0	0	0	0	0	0	0	0	0	0	0	0	0	0
6:30 PM	0	0	0	0	0	0	0	0	0	0	0	0	0	0
6:45 PM	0	0	0	0	0	0	0	0	0	0	0	0	0	0
7:00 PM	0	0	0	0	0	0	0	0	0	0	0	0	0	0
7:15 PM	0	0	0	0	0	0	0	0	0	0	0	0	0	0
7:30 PM	0	0	0	0	0	0	0	0	0	0	0	0	0	0
7:45 PM	0	0	0	0	0	0	0	0	0	0	0	0	0	0
8:00 PM	0	0	0	0	0	0	0	0	0	0	0	0	0	0
8:15 PM	0	0	0	0	0	0	0	0	0	0	0	0	0	0
8:30 PM	0	0	0	0	0	0	0	0	0	0	0	0	0	0
8:45 PM	0	0	0	0	0	0	0	0	0	0	0	0	0	0
9:00 PM	0	0	0	0	0	0	0	0	0	0	0	0	0	0
9:15 PM	0	0	0	0	0	0	0	0	0	0	0	0	0	0
9:30 PM	0	0	0	0	0	0	0	0	0	0	0	0	0	0
9:45 PM	0	0	0	0	0	0	0	0	0	0	0	0	0	0

Project Count Date	Berkshire/Hump 9/20/2023	ohrey Traffic Calr	ning Petition	F	Peds + Bikes i	n Crosswalks			Subtitle or Limit	s:		Client: Project #:	Village of Oak Par 3758	k
			Fair Oaks	Avenue					Berkshir	e Street				
	A	cross North Leg		A	cross South Leg			Across East Leg		A	cross West Leg		Intersection	Hour
Start Time	EB	WB	Total	EB	WB	Total	NB	SB	Total	NB	SB	Total	Total	Sums
10:00 PM	0	0	0	0	0	0	0	0	0	0	0	0	0	0
10:15 PM	0	0	0	0	0	0	0	0	0	0	0	0	0	0
10:30 PM	0	0	0	0	0	0	0	0	0	0	0	0	0	0
10:45 PM	0	0	0	0	0	0	0	0	0	0	0	0	0	0
11:00 PM	0	0	0	0	0	0	0	0	0	0	0	0	0	0
11:15 PM	0	0	0	0	0	0	0	0	0	0	0	0	0	
11:30 PM	0	0	0	0	0	0	0	0	0	0	0	0	0	
11:45 PM	0	0	0	0	0	0	0	0	0	0	0	0	0	
TOTAL	90	84	174	67	79	146	19	11	30	27	23	50	400	
Totals for Traffi	c Peak Hour													
A.M. Peak	EB	WB	Total	EB	WB	Total	NB	SB	Total	NB	SB	Total	Total	
7:15 AM	24	30	54	18	31	49	4	1	5	1	7	8	116	
P.M. Peak														
4:30 PM	10	5	15	7	7	14	3	2	5	8	1	9	43	
7:15 AM	1 24	30	54	18	31	49	4	1	5	1	7	8	3 116	46

### Total Bicycles (1-hour intervals)

Count Date	9/20/202	3													-				
				Fa	air Oaks /								B	erkshire					
		North A	pproach			South A	pproach		Both		East A	oproach			West A	pproach		Both	Intersectio
Start Time	Right	Thru	Left	Total	Right	Thru	Left	Total	Approaches	Right	Thru	Left	Total	Right	Thru	Left	Total	Approaches	Total
12:00 AM	0	0	0	0	0	0	0	0	0	0	0	0	0	0	0	0	0	0	0
1:00 AM	0	0	0	0	0	0	0	0	0	0	0	0	0	0	0	0	0	0	0
2:00 AM	0	0	0	0	0	0	0	0	0	0	0	0	0	0	0	0	0	0	0
3:00 AM	0	0	0	0	0	0	0	0	0	0	0	0	0	0	0	0	0	0	0
4:00 AM	0	0	0	0	0	0	0	0	0	0	0	0	0	0	0	0	0	0	0
5:00 AM	0	0	0	0	0	0	0	0	0	0	0	0	0	0	0	0	0	0	0
6:00 AM	0	0	0	0	0	0	0	0	0	0	0	0	0	0	0	0	0	0	0
7:00 AM	0	1	0	1	1	1	0	2	3	0	2	0	2	0	1	0	1	3	6
8:00 AM	3	5	0	8	0	0	0	0	8	0	12	8	20	0	1	0	1	21	29
9:00 AM	0	0	0	0	0	0	0	0	0	0	0	0	0	0	0	0	0	0	0
10:00 AM	0	0	0	0	0	0	0	0	0	0	0	0	0	0	0	0	0	0	0
11:00 AM	0	0	0	0	0	0	0	0	0	0	0	0	0	0	0	0	0	0	0
12:00 PM	0	0	0	0	0	0	0	0	0	0	0	0	0	0	0	0	0	0	0
1:00 PM	0	0	0	0	0	0	0	0	0	0	0	0	0	0	0	0	0	0	0
2:00 PM	0	0	0	0	0	0	0	0	0	0	0	0	0	0	2	0	2	2	2
3:00 PM	0	0	0	0	6	0	3	9	9	1	3	1	5	0	8	0	8	13	22
4:00 PM	1	0	0	1	3	1	0	4	5	0	7	2	9	0	3	1	4	13	18
5:00 PM	0	3	0	3	2	2	0	4	7	0	4	1	5	0	8	0	8	13	20
6:00 PM	0	0	0	0	0	0	0	0	0	0	0	0	0	0	0	0	0	0	0
7:00 PM	0	0	0	0	0	0	0	0	0	0	0	0	0	0	0	0	0	0	0
8:00 PM	0	0	0	0	0	0	0	0	0	0	0	0	0	0	0	0	0	0	0
9:00 PM	0	0	0	0	0	0	0	0	0	0	0	0	0	0	0	0	0	0	0
10:00 PM	0	0	0	0	0	0	0	0	0	0	0	0	0	0	0	0	0	0	0
11:00 PM	0	0	0	0	0	0	0	0	0	0	0	0	0	0	0	0	0	0	0
TOTAL	4	9 <u>24-Hour E</u> North Leg		<b>13</b> unt 20	12	4	3	19	32	1	28	12	41	0	23	1	24	65	97

### Total Bicycles (15-minute intervals)

Count Date	9/20/202	3																		
				Fa	air Oaks A	Avenue							E	Berkshire	Street					
		North A	pproach			South A	pproach		Both		East A	oproach			West A	pproach		Both	Intersection	Hour
Start Time	Right	Thru	Left	Total	Right	Thru	Left	Total	Approaches	Right	Thru	Left	Total	Right	Thru	Left	Total	Approaches	Total	Sums
12:00 AM	0	0	0	0	0	0	0	0	0	0	0	0	0	0	0	0	0	0	0	0
12:15 AM	0	0	0	0	0	0	0	0	0	0	0	0	0	0	0	0	0	0	0	0
12:30 AM	0	0	0	0	0	0	0	0	0	0	0	0	0	0	0	0	0	0	0	0
12:45 AM	0	0	0	0	0	0	0	0	0	0	0	0	0	0	0	0	0	0	0	0
1:00 AM	0	0	0	0	0	0	0	0	0	0	0	0	0	0	0	0	0	0	0	0
1:15 AM	0	0	0	0	0	0	0	0	0	0	0	0	0	0	0	0	0	0	0	0
1:30 AM	0	0	0	0	0	0	0	0	0	0	0	0	0	0	0	0	0	0	0	0
1:45 AM	0	0	0	0	0	0	0	0	0	0	0	0	0	0	0	0	0	0	0	0
2:00 AM	0	0	0	0	0	0	0	0	0	0	0	0	0	0	0	0	0	0	0	0
2:15 AM	0	0	0	0	0	0	0	0	0	0	0	0	0	0	0	0	0	0	0	0
2:30 AM	0	0	0	0	0	0	0	0	0	0	0	0	0	0	0	0	0	0	0	0
2:45 AM	0	0	0	0	0	0	0	0	0	0	0	0	0	0	0	0	0	0	0	0
3:00 AM	0	0	0	0	0	0	0	0	0	0	0	0	0	0	0	0	0	0	0	0
3:15 AM	0	0	0	0	0	0	0	0	0	0	0	0	0	0	0	0	0	0	0	0
3:30 AM	0	0	0	0	0	0	0	0	0	0	0	0	0	0	0	0	0	0	0	0
3:45 AM	0	0	0	0	0	0	0	0	0	0	0	0	0	0	0	0	0	0	0	0
4:00 AM	0	0	0	0	0	0	0	0	0	0	0	0	0	0	0	0	0	0	0	0
4:15 AM	0	0	0	0	0	0	0	0	0	0	0	0	0	0	0	0	0	0	0	0
4:30 AM	0	0	0	0	0	0	0	0	0	0	0	0	0	0	0	0	0	0	0	0
4:45 AM	0	0	0	0	0	0	0	0	0	0	0	0	0	0	0	0	0	0	0	0
5:00 AM	0	0	0	0	0	0	0	0	0	0	0	0	0	0	0	0	0	0	0	0
5:15 AM	0	0	0	0	0	0	0	0	0	0	0	0	0	0	0	0	0	0	0	0
5:30 AM	0	0	0	0	0	0	0	0	0	0	0	0	0	0	0	0	0	0	0	0
5:45 AM	0	0	0	0	0	0	0	0	0	0	0	0	0	0	0	0	0	0	0	0
6:00 AM	0	0	0	0	0	0	0	0	0	0	0	0	0	0	0	0	0	0	0	0
6:15 AM	0	0	0	0	0	0	0	0	0	0	0	0	0	0	0	0	0	0	0	1
6:30 AM	0	0	0	0	0	0	0	0	0	0	0	0	0	0	0	0	0	0	0	4
6:45 AM	0	0	0	0	0	0	0	0	0	0	0	0	0	0	0	0	0	0	0	5
7:00 AM	0	0	0	0	0	0	0	0	0	0	1	0	1	0	0	0	0	1	1	6
7:15 AM	0	1	0	1	1	1	0	2	3	0	0	0	0	0	0	0	0	0	3	8
7:30 AM	0	0	0	0	0	0	0	0	0	0	0	0	0	0	1	0	1	1	1	10
7:45 AM	0	0	0	0	0	0	0	0	0	0	1	0	1	0	0	0	0	1	1	15

### Total Bicycles (15-minute intervals)

Count Date	9/20/202	3																		
				Fa	air Oaks A	Avenue							B	erkshire	Street					
		North A	pproach			South A	pproach		Both		East Ap	proach			West A	pproach		Both	Intersection	Hour
Start Time	Right	Thru	Left	Total	Right	Thru	Left	Total	Approaches	Right	Thru	Left	Total	Right	Thru	Left	Total	Approaches	Total	Sums
8:00 AM	0	1	0	1	0	0	0	0	1	0	2	0	2	0	0	0	0	2	3	29
8:15 AM	2	0	0	2	0	0	0	0	2	0	3	0	3	0	0	0	0	3	5	26
8:30 AM	0	1	0	1	0	0	0	0	1	0	4	0	4	0	1	0	1	5	6	21
8:45 AM	1	3	0	4	0	0	0	0	4	0	3	8	11	0	0	0	0	11	15	15
9:00 AM	0	0	0	0	0	0	0	0	0	0	0	0	0	0	0	0	0	0	0	0
9:15 AM	0	0	0	0	0	0	0	0	0	0	0	0	0	0	0	0	0	0	0	0
9:30 AM	0	0	0	0	0	0	0	0	0	0	0	0	0	0	0	0	0	0	0	0
9:45 AM	0	0	0	0	0	0	0	0	0	0	0	0	0	0	0	0	0	0	0	0
10:00 AM	0	0	0	0	0	0	0	0	0	0	0	0	0	0	0	0	0	0	0	0
10:15 AM	0	0	0	0	0	0	0	0	0	0	0	0	0	0	0	0	0	0	0	0
10:30 AM	0	0	0	0	0	0	0	0	0	0	0	0	0	0	0	0	0	0	0	0
10:45 AM	0	0	0	0	0	0	0	0	0	0	0	0	0	0	0	0	0	0	0	0
11:00 AM	0	0	0	0	0	0	0	0	0	0	0	0	0	0	0	0	0	0	0	0
11:15 AM	0	0	0	0	0	0	0	0	0	0	0	0	0	0	0	0	0	0	0	0
11:30 AM	0	0	0	0	0	0	0	0	0	0	0	0	0	0	0	0	0	0	0	0
11:45 AM	0	0	0	0	0	0	0	0	0	0	0	0	0	0	0	0	0	0	0	0
12:00 PM	0	0	0	0	0	0	0	0	0	0	0	0	0	0	0	0	0	0	0	0
12:15 PM	0	0	0	0	0	0	0	0	0	0	0	0	0	0	0	0	0	0	0	0
12:30 PM	0	0	0	0	0	0	0	0	0	0	0	0	0	0	0	0	0	0	0	0
12:45 PM	0	0	0	0	0	0	0	0	0	0	0	0	0	0	0	0	0	0	0	0
1:00 PM	0	0	0	0	0	0	0	0	0	0	0	0	0	0	0	0	0	0	0	0
1:15 PM	0	0	0	0	0	0	0	0	0	0	0	0	0	0	0	0	0	0	0	1
1:30 PM	0	0	0	0	0	0	0	0	0	0	0	0	0	0	0	0	0	0	0	2
1:45 PM	0	0	0	0	0	0	0	0	0	0	0	0	0	0	0	0	0	0	0	2
2:00 PM	0	0	0	0	0	0	0	0	0	0	0	0	0	0	1	0	1	1	1	2
2:15 PM	0	0	0	0	0	0	0	0	0	0	0	0	0	0	1	0	1	1	1	1
2:30 PM	0	0	0	0	0	0	0	0	0	0	0	0	0	0	0	0	0	0	0	8
2:45 PM	0	0	0	0	0	0	0	0	0	0	0	0	0	0	0	0	0	0	0	14
3:00 PM	0	0	0	0	0	0	0	0	0	0	0	0	0	0	0	0	0	0	0	22
3:15 PM	0	0	0	0	4	0	1	5	5	0	0	0	0	0	3	0	3	3	8	27
3:30 PM	0	0	0	0	2	0	0	2	2	1	1	0	2	0	2	0	2	4	6	25
3:45 PM	0	0	0	0	0	0	2	2	2	0	2	1	3	0	3	0	3	6	8	23

### Total Bicycles (15-minute intervals)

Count Date	9/20/202	3																		
				Fa	air Oaks A	Avenue							B	erkshire	Street					
		North A	Approach			South A	pproach		Both		East A	oproach			West A	pproach		Both	Intersection	Hour
Start Time	Right	Thru	Left	Total	Right	Thru	Left	Total	Approaches	Right	Thru	Left	Total	Right	Thru	Left	Total	Approaches	Total	Sums
4:00 PM	0	0	0	0	0	0	0	0	0	0	3	2	5	0	0	0	0	5	5	18
4:15 PM	1	0	0	1	1	0	0	1	2	0	2	0	2	0	2	0	2	4	6	18
4:30 PM	0	0	0	0	2	0	0	2	2	0	0	0	0	0	1	1	2	2	4	14
4:45 PM	0	0	0	0	0	1	0	1	1	0	2	0	2	0	0	0	0	2	3	15
5:00 PM	0	0	0	0	0	0	0	0	0	0	0	0	0	0	5	0	5	5	5	20
5:15 PM	0	1	0	1	1	0	0	1	2	0	0	0	0	0	0	0	0	0	2	15
5:30 PM	0	0	0	0	1	1	0	2	2	0	0	1	1	0	2	0	2	3	5	13
5:45 PM	0	2	0	2	0	1	0	1	3	0	4	0	4	0	1	0	1	5	8	8
6:00 PM	0	0	0	0	0	0	0	0	0	0	0	0	0	0	0	0	0	0	0	0
6:15 PM	0	0	0	0	0	0	0	0	0	0	0	0	0	0	0	0	0	0	0	0
6:30 PM	0	0	0	0	0	0	0	0	0	0	0	0	0	0	0	0	0	0	0	0
6:45 PM	0	0	0	0	0	0	0	0	0	0	0	0	0	0	0	0	0	0	0	0
7:00 PM	0	0	0	0	0	0	0	0	0	0	0	0	0	0	0	0	0	0	0	0
7:15 PM	0	0	0	0	0	0	0	0	0	0	0	0	0	0	0	0	0	0	0	0
7:30 PM	0	0	0	0	0	0	0	0	0	0	0	0	0	0	0	0	0	0	0	0
7:45 PM	0	0	0	0	0	0	0	0	0	0	0	0	0	0	0	0	0	0	0	0
8:00 PM	0	0	0	0	0	0	0	0	0	0	0	0	0	0	0	0	0	0	0	0
8:15 PM	0	0	0	0	0	0	0	0	0	0	0	0	0	0	0	0	0	0	0	0
8:30 PM	0	0	0	0	0	0	0	0	0	0	0	0	0	0	0	0	0	0	0	0
8:45 PM	0	0	0	0	0	0	0	0	0	0	0	0	0	0	0	0	0	0	0	0
9:00 PM	0	0	0	0	0	0	0	0	0	0	0	0	0	0	0	0	0	0	0	0
9:15 PM	0	0	0	0	0	0	0	0	0	0	0	0	0	0	0	0	0	0	0	0
9:30 PM	0	0	0	0	0	0	0	0	0	0	0	0	0	0	0	0	0	0	0	0
9:45 PM	0	0	0	0	0	0	0	0	0	0	0	0	0	0	0	0	0	0	0	0
10:00 PM	0	0	0	0	0	0	0	0	0	0	0	0	0	0	0	0	0	0	0	0
10:15 PM	0	0	0	0	0	0	0	0	0	0	0	0	0	0	0	0	0	0	0	0
10:30 PM	0	0	0	0	0	0	0	0	0	0	0	0	0	0	0	0	0	0	0	0
10:45 PM	0	0	0	0	0	0	0	0	0	0	0	0	0	0	0	0	0	0	0	0
11:00 PM	0	0	0	0	0	0	0	0	0	0	0	0	0	0	0	0	0	0	0	0
11:15 PM	0	0	0	0	0	0	0	0	0	0	0	0	0	0	0	0	0	0	0	
11:30 PM	0	0	0	0	0	0	0	0	0	0	0	0	0	0	0	0	0	0	0	
11:45 PM	0	0	0	0	0	0	0	0	0	0	0	0	0	0	0	0	0	0	0	
TOTAL	4	9	0	13	12	4	3	19	32	1	28	12	41	0	23	1	24	65	97	

Total Bicycles (15-minute intervals)

00.	anceate	5/20/202	0																		
					Fa	ir Oaks A	Avenue							В	erkshire	Street					
		North Approach South Approach Both										East Ap	proach			West A	pproach		Both	Intersection	Hour
Sta	art Time	Right	Thru	Left	Total	Right	Thru	Left	Total	Approaches	Right	Thru	Left	Total	Right	Thru	Left	Total	Approaches	Total	Sums

#### Morning Peak Hour

		North A	pproach			South A	pproach		Both		East Ap	proach			West A	pproach		Both	Intersection
	Right Thru Left Tot				Right	Thru	Left	Total	Approaches	Right	Thru	Left	Total	Right	Thru	Left	Total	Approaches	Total
7:15 AM	0	2	0	2	1	1	0	2	4	0	3	0	3	0	1	0	1	4	8

#### Evening Peak Hour

		North A	pproach			South A	pproach		Both		East Ap	oproach			West A	pproach		Both	Intersection
	Right Thru Left To				Right	Thru	Left	Total	Approaches	Right	Thru	Left	Total	Right	Thru	Left	Total	Approaches	Total
4:30 PM	0	1	0	1	3	1	0	4	5	0	2	0	2	0	6	1	7	9	14

## **APPENDIX B**

Speed Data

## Site Code: Berkshire Street Station ID: East Leg

Latitude: 41.903721 Longitude: -87.788513 Direction: West, WB

9/19/2023		> 15 - 17.5	> 17.5 - 20	> 20 - 22.5	> 22.5 - 25	> 25 - 27.5	> 27.5 - 30	> 30 - 35	> 35 - 40	> 40 - 45	> 45 - 50		
	0 - 15 MPH	MPH	MPH	MPH	MPH	MPH	MPH	MPH	MPH	MPH	MPH	> 50 MPH	Total
12:00 AM		0	0	0	0	0	0	0	0	0	0	0	0
1:00	1	0	0	0	0	0	0	0	0	0	0	0	1
2:00	0	0	0	0	1	0	0	0	0	0	0	0	1
3:00	0	0	0	0	0	0	0	0	0	0	0	0	0
4:00		0	0	0	0	1	1	1	0	0	0	0	3
5:00	0	0	3	0	3	3	1	3	0	0	0	0	13
6:00	3	1	3	7	6	3	6	2	0	0	0	0	31
7:00	9	0	3	13	20	15	9	2	0	0	0	0	71
8:00		9	6	9	16	7	2	3	0	0	0	0	54
9:00		5	4	14	12	5	0	1	0	0	0	0	43
10:00	3	1	6	5	4	1	1	0	0	0	0	0	21
11:00		2	2	11	12	5	2	1	0	0	0	0	37
12:00 PM		2	5	6	7	4	2	0	0	0	0	0	28
1:00	2	2	5	5	9	6	1	1	0	0	0	0	31
2:00	1	2	5	8	8	6	3	1	0	0	0	0	34
3:00	5	4	8	15	10	2	1	0	0	0	0	0	45
4:00	44	1	10	15	14	10	0	0	0	0	0	0	94
5:00	3	7	7	24	18	9	5	0	0	0	0	0	73
6:00	2	4	9	13	19	2	0	0	0	0	0	0	49
7:00	0	1	7	9	7	4	0	0	0	0	0	0	28
8:00	0	1	3	4	3	0	1	0	0	0	0	0	12
9:00	1	1	6	1	0	2	1	0	0	0	0	0	12
10:00	0	0	2	0	3	1	0	1	0	0	0	0	7
11:00		0	0	2	1	1	0	0	0	0	0	0	4
Total	82	43	94	161	173	87	36	16	0	0	0	0	692

### Site Code: Berkshire Street Station ID: East Leg

Latitude: 41.903721 Longitude: -87.788513

Direction: West, WB

9/20/2023		> 15 - 17.5	> 17.5 - 20	> 20 - 22.5	> 22.5 - 25	> 25 - 27.5	> 27.5 - 30	> 30 - 35	> 35 - 40	> 40 - 45	> 45 - 50		
	0 - 15 MPH	MPH	MPH	MPH	MPH	MPH	MPH	MPH	MPH	MPH	MPH	> 50 MPH	Total
12:00 AM		0	0	0	0	1	0	0	0	0	0	0	1
1:00		0	0	0	0	0	0	0	0	0	0	0	0
2:00		0	0	0	0	0	0	0	0	0	0	0	0
3:00		0	1	0	0	0	0	0	0	0	0	0	1
4:00		0	0	0	0	1	0	0	0	0	0	0	2
5:00		1	2	1	4	3	3	2	1	0	0	0	19
6:00	2	0	8	9	6	5	1	4	0	0	0	0	35
7:00		6	5	10	18	6	3	0	0	0	0	0	49
8:00		6	16	16	8	5	0	2	0	0	0	0	65
9:00		4	12	9	7	1	0	0	1	0	0	0	41
10:00		1	8	3	5	3	0	0	0	0	0	0	22
11:00		5	10	7	2	4	0	0	0	0	0	0	32
12:00 PM		5	7	12	7	2	1	0	0	0	0	0	36
1:00		3	13	8	5	1	0	0	0	0	0	0	34
2:00	2	2	6	11	11	0	1	0	0	0	0	0	33
3:00	4	4	8	16	11	1	2	1	0	0	0	0	47
4:00	8	0	13	23	23	8	3	0	0	0	0	0	78
5:00	3	2	16	17	16	3	1	0	0	0	0	0	58
6:00	5	5	15	13	11	3	1	0	0	0	0	0	53
7:00	1	2	5	7	4	3	1	0	0	0	0	0	23
8:00		0	1	5	2	1	0	1	0	0	0	0	13
9:00		0	1	4	3	1	0	0	0	0	0	0	10
10:00	0	0	0	0	5	3	0	0	0	0	0	0	8
11:00	0	0	1	0	0	1	2	0	0	0	0	0	4
Total		46		171	148	56	19	10	2	0	0	0	664
Grand Total		89		332	321	143	55	26	2	0	0	0	1356
Stats			Percentile		50th	85th	95th						
			Speed	16	21	25	27						
		Mean Spe	eed (Average)	21.5									

Mean Speed (Average) 10 MPH Pace Speed

> Number in Pace Percent in Pace

Percent in Pace77.0%Number > 25 MPH226

18-27

1038

 Number > 25 MPH
 226

 Percent > 25 MPH
 16.7%

## Site Code: Berkshire Street Station ID: East Leg

Latitude: 41.903721 Longitude: -87.788513 Direction: East, EB

9/19/2023		> 15 - 17.5	> 17.5 - 20	> 20 - 22.5	> 22.5 - 25	> 25 - 27.5	> 27.5 - 30	> 30 - 35	> 35 - 40	> 40 - 45	> 45 - 50		
	0 - 15 MPH	MPH	MPH	MPH	MPH	MPH	MPH	MPH	MPH	MPH	MPH	> 50 MPH	Total
12:00 AM		0	0	0	0	0	0	0	0	0	0	0	0
1:00		0	0	0	0	0	0	0	0	0	0	0	1
2:00	0	0	0	0	0	0	0	0	0	0	0	0	0
3:00	0	0	0	0	0	0	0	0	0	0	0	0	0
4:00	0	0	0	0	0	0	0	0	0	0	0	0	0
5:00	1	0	0	0	0	0	0	0	0	0	0	0	1
6:00	2	0	1	0	3	3	0	0	0	0	0	0	9
7:00	4	1	5	8	13	6	11	6	0	0	0	0	54
8:00		3	6	6	8	10	2	2	0	0	0	0	45
9:00	1	0	2	2	5	1	2	1	1	0	0	0	15
10:00	1	1	2	3	1	3	1	0	0	0	0	0	12
11:00		1	2	6	7	3	1	1	0	0	0	0	23
12:00 PM	2	3	3	1	8	7	4	2	0	0	0	0	30
1:00	7	4	3	5	3	1	0	1	0	0	0	0	24
2:00	2	1	3	4	8	6	2	4	0	0	0	0	30
3:00	10	2	8	8	15	7	4	1	0	0	0	0	55
4:00	6	4	6	15	12	6	3	1	0	0	0	0	53
5:00	7	0	6	11	18	4	7	1	0	0	0	0	54
6:00	4	1	3	3	10	6	5	2	0	0	0	0	34
7:00	1	2	8	2	6	3	3	1	0	0	0	0	26
8:00	2	3	0	6	7	0	1	0	0	0	0	0	19
9:00	1	0	3	0	3	0	0	0	0	0	0	0	7
10:00	1	0	2	0	2	1	0	0	0	0	0	0	6
11:00	0	0	1	0	1	1	0	0	0	0	0	0	3
Total	63	26	64	80	130	68	46	23	1	0	0	0	501

## Site Code: Berkshire Street Station ID: East Leg

Latitude: 41.903721 Longitude: -87.788513

### Direction: East, EB

9/20/2023		> 15 - 17.5	> 17.5 - 20	> 20 - 22.5	> 22.5 - 25	> 25 - 27.5	> 27.5 - 30	> 30 - 35	> 35 - 40	> 40 - 45	> 45 - 50		
	0 - 15 MPH	MPH	MPH	MPH	MPH	MPH	MPH	MPH	MPH	MPH	MPH	> 50 MPH	Total
12:00 AM	0	0	0	0	0	0	0	0	0	0	0	0	0
1:00	0	0	0	0	0	0	0	0	0	0	0	0	0
2:00	0	0	0	0	0	0	0	0	0	0	0	0	0
3:00	0	0	0	0	0	0	0	0	0	0	0	0	0
4:00	0	0	0	0	1	0	0	0	0	0	0	0	1
5:00	3	0	0	0	2	1	0	0	0	0	0	0	6
6:00	0	0	0	2	3	2	0	1	0	0	0	0	8
7:00	10	3	5	8	12	9	4	2	0	0	0	0	53
8:00	8	4	9	11	11	3	5	0	0	0	0	0	51
9:00	6	1	4	7	6	6	0	1	0	0	0	0	31
10:00	8	1	13	7	4	1	0	0	0	0	0	0	34
11:00	7	2	8	7	6	4	1	0	0	0	0	0	35
12:00 PM	6	5	5	6	5	2	0	1	0	0	0	0	30
1:00	4	4	11	7	0	2	0	0	0	0	0	1	29
2:00	6	2	8	6	3	6	1	0	0	0	0	0	32
3:00	11	7	6	6	5	7	2	1	0	0	0	0	45
4:00	12	1	6	9	19	11	2	1	0	0	0	0	61
5:00	14	9	13	22	20	6	2	0	0	0	0	0	86
6:00	9	5	10	16	6	5	0	0	0	0	0	1	52
7:00	4	3	8	8	13	2	0	0	0	0	0	0	38
8:00	2	1	2	1	10	3	1	1	0	0	0	0	21
9:00	3	0	2	0	1	3	0	0	0	0	0	0	9
10:00	1	0	2	0	3	0	1	0	0	0	0	0	7
11:00	0	0	0	0	1	0	0	0	0	0	0	0	1
Total	114	48	112	123	131	73	19	8	0	0	0	2	630
Grand Total	177	74		203		141	65	31	1	0	0	2	1131
Stats			Percentile	15th		85th	95th						
			Speed	14	21	26	29						
		Mean Spe	ed (Average)	21.4									

10 MPH Pace Speed 18-27

Number in Pace

Percent in Pace

Number > 25 MPH

240 Percent > 25 MPH 21.2%

772 68.0%

## Site Code: Fair Oaks Avenue Station ID: North Leg

Latitude: 41.903721 Longitude: -87.788513 Direction: South, SB

9/19/2023		> 15 - 17.5	> 17.5 - 20	> 20 - 22.5	> 22.5 - 25	> 25 - 27.5	> 27.5 - 30	> 30 - 35	> 35 - 40	> 40 - 45	> 45 - 50		
	0 - 15 MPH	MPH	MPH	MPH	MPH	MPH	MPH	MPH	MPH	MPH	MPH	> 50 MPH	Total
12:00 AM	0	0	0	0	0	0	0	0	1	0	0	0	1
1:00	0	0	0	0	0	0	0	0	0	0	0	0	0
2:00		0	1	0	0	0	0	0	0	0	0	0	1
3:00	1	0	0	0	0	0	0	0	0	0	0	0	1
4:00		0	0	0	0	0	0	0	0	0	0	0	0
5:00	2	0	0	0	0	0	0	0	0	0	0	0	2
6:00	2	0	0	0	0	0	0	0	0	0	0	0	2
7:00		0	1	3	4	1	1	0	0	0	0	0	13
8:00	0	0	0	5	4	0	1	2	0	0	0	0	12
9:00	3	0	0	3	0	0	0	0	0	0	0	0	6
10:00	3	0	2	1	0	1	2	0	0	0	0	0	9
11:00		1	0	1	1	3	1	0	0	0	0	0	9
12:00 PM		0	1	1	1	1	3	0	0	0	0	0	7
1:00		0	2	1	3	2	1	2	0	0	0	0	14
2:00	2	1	1	1	3	0	0	0	1	0	0	0	9
3:00	1	1	3	2	5	6	1	1	0	0	0	0	20
4:00	6	3	1	2	5	3	2	1	0	0	0	0	23
5:00	2	0	6	7	5	6	3	0	0	0	0	0	29
6:00	2	0	1	3	5	0	3	0	1	0	0	0	15
7:00	3	0	3	1	1	3	0	0	0	0	0	0	11
8:00	0	1	0	0	1	2	1	0	0	0	0	0	5
9:00	1	0	2	3	2	0	0	0	0	0	0	0	8
10:00		1	0	0	0	0	0	0	0	0	0	0	2
11:00		0	0	1	0	0	0	0	0	0	0	0	1
Total	37	8	24	35	40	28	19	6	3	0	0	0	200

## Site Code: Fair Oaks Avenue Station ID: North Leg

Latitude: 41.903721 Longitude: -87.788513

Direction: South, SB

9/20/2023		> 15 - 17.5	> 17.5 - 20		> 22.5 - 25	> 25 - 27.5	> 27.5 - 30	> 30 - 35	> 35 - 40	> 40 - 45	> 45 - 50		
	0 - 15 MPH	MPH	MPH	MPH	MPH	MPH	MPH	MPH	MPH	MPH	MPH	> 50 MPH	Total
12:00 AM	0	0	0	0	0	0	0	0	0	0	0	0	0
1:00	0	0	0	0	0	0	0	0	0	0	0	0	0
2:00	0	0	0	0	0	0	0	0	0	0	0	0	0
3:00	0	0	0	0	0	0	0	0	0	0	0	0	0
4:00	0	0	0	0	0	0	0	0	0	0	0	0	0
5:00	3	0	0	0	0	0	0	0	0	0	0	0	3
6:00	1	0	0	0	0	0	1	0	0	0	0	0	2
7:00	3	0	2	1	1	3	2	0	0	0	0	0	12
8:00	2	2	2	1	6	1	0	2	0	0	0	0	16
9:00	0	0	3	2	5	3	1	1	0	0	0	0	15
10:00	1	0	0	0	2	0	2	2	0	0	0	0	7
11:00	3	0	2	1	5	1	1	0	0	0	0	0	13
12:00 PM	3	0	1	2	1	1	0	0	0	0	0	0	8
1:00	2	1	0	4	2	3	0	0	0	0	0	0	12
2:00	1	1	1	3	2	1	0	1	1	0	0	0	11
3:00	3	1	1	7	5	2	1	0	1	0	0	0	21
4:00	1	1	2	1	8	7	4	0	1	0	0	0	25
5:00	3	0	1	2	3	4	2	0	0	0	0	0	15
6:00	4	0	3	3	3	4	1	1	0	0	0	0	19
7:00	1	1	0	2	3	2	0	2	0	0	0	0	11
8:00	0	0	1	0	1	0	1	0	0	0	0	0	3
9:00	0	0	1	1	0	0	1	0	0	0	0	0	3
10:00	0	0	0	2	0	0	0	1	1	0	0	0	4
11:00	0	0	0	0	1	0	0	0	0	0	0	0	11
Total	31	7	20	32	48	32	17	10	4	0	0	0	201
Grand Total	68	15	44	67	88	60	36	16	7	0	0	0	401
Stats			Percentile	15th	50th	85th	95th						
			Speed	14	22	27	30						
			ed (Average)	22.5									
		10 MPF	I Pace Speed	19-28									

Number in Pace

Percent in Pace

Number > 25 MPH 119

262

66.0%

Percent > 25 MPH 29.7%

### Site Code: Fair Oaks Avenue Station ID: North Leg

Latitude: 41.903721 Longitude: -87.788513 Direction: North, NB

9/19/2023 Time	0 - 15 MPH	> 15 - 17.5 MPH	> 17.5 - 20 MPH	> 20 - 22.5 MPH	> 22.5 - 25 MPH	> 25 - 27.5 MPH	> 27.5 - 30 MPH	> 30 - 35 MPH	> 35 - 40 MPH	> 40 - 45 MPH	> 45 - 50 MPH	> 50 MPH	Total
12:00 AM	0	0	0	0	0	0	0	0	0	0	0	0	0
1:00	0	0	0	0	0	0	0	0	0	0	0	0	0
2:00		0	0	0	0	0	0	0	0	0	0	0	0
3:00		0	0	0	0	0	0	0	0	0	0	0	0
4:00		0	0	0	0	0	0	0	0	0	0	0	0
5:00		0	0	0	0	0	0	0	0	0	0	0	1
6:00		0	0	1	5	1	3	1	0	0	0	0	15
7:00		3	2	4	9	5	5	1	1	1	0	0	36
8:00		2	2	1	5	4	3	1	0	0	0	0	19
9:00		0	2	0	0	2	3	0	0	0	0	0	10
10:00		1	0	0	4	1	0	2	0	0	0	0	10
11:00		1	0	0	1	0	0	0	0	0	0	0	4
12:00 PM		0	0	4	4	1	2	0	0	0	0	0	11
1:00		0	0	4	4	1	1	0	0	0	0	0	11
2:00		0	0	3	2	0	1	0	0	0	0	0	6
3:00	1	1	0	3	5	5	1	2	0	0	0	0	18
4:00		1	1	1	7	3	1	2	0	1	0	0	18
5:00	5	2	2	7	5	4	2	0	0	1	0	0	28
6:00	0	1	4	3	5	4	1	2	1	0	0	0	21
7:00	4	0	1	2	2	0	0	0	0	0	0	0	9
8:00	0	1	1	0	1	0	0	0	0	0	0	0	3
9:00	0	0	0	0	1	0	0	0	0	0	0	0	1
10:00	1	0	0	1	0	0	0	0	0	0	0	0	2
11:00	0	0	0	0	0	1	0	0	0	0	0	0	1
Total	31	13	15	34	60	32	23	11	2	3	0	0	224

### Site Code: Fair Oaks Avenue Station ID: North Leg

Latitude: 41.903721 Longitude: -87.788513 Direction: North, NB

9/20/2023		> 15 - 17.5	> 17.5 - 20	> 20 - 22.5	> 22.5 - 25	> 25 - 27.5	> 27.5 - 30	> 30 - 35	> 35 - 40	> 40 - 45	> 45 - 50		
	0 - 15 MPH	MPH	MPH	MPH	MPH	MPH	MPH	MPH	MPH	MPH	MPH	> 50 MPH	Total
12:00 AM		0	0	0	0	0	0	0	0	0	0	0	0
1:00		0	0	0	0	0	0	0	0	0	0	0	0
2:00		0	0	0	0	0	0	0	0	0	0	0	0
3:00		0	0	0	0	0	0	0	0	0	0	0	0
4:00		0	0	0	0	1	0	1	0	0	0	0	2
5:00		0	0	0	0	1	0	0	0	0	0	0	2
6:00		1	0	0	3	0	1	1	0	0	0	0	9
7:00		0	0	3	7	7	2	3	0	0	0	0	26
8:00		1	2	2	5	4	4	1	1	0	0	0	27
9:00		1	2	0	6	3	1	1	0	0	0	0	19
10:00		0	2	4	2	1	2	1	0	0	0	0	14
11:00		1	1	1	4	3	1	0	0	0	0	0	16
12:00 PM	4	2	0	5	1	3	1	0	0	0	0	0	16
1:00		1	1	3	1	2	0	0	0	0	0	0	9
2:00		1	1	2	1	2	2	1	0	0	0	1	11
3:00		0	2	3	4	0	1	1	0	0	0	0	13
4:00	3	2	2	2	8	3	2	0	0	0	0	0	22
5:00	6	3	4	7	3	1	0	0	0	0	0	0	24
6:00	4	3	2	6	3	2	2	1	0	0	0	1	24
7:00		1	2	2	5	0	0	0	0	0	0	0	11
8:00	1	1	4	2	0	0	0	0	0	0	0	0	8
9:00		0	0	0	0	0	1	0	0	0	0	0	2
10:00	0	0	0	0	0	1	0	0	0	0	0	0	1
11:00	0	0	0	0	0	0	0	0	0	0	0	0	0
Total						34		11	1	0	0	2	256
Grand Total		31	40			66		22	3	3	0	2	480
Stats			Percentile										
			Speed		22	27	30						
		Mean Spe	eed (Average)	22.5									

Mean Speed (Average) 10 MPH Pace Speed

Number in Pace

Percent in Pace

63.0% Number > 25 MPH

139 Percent > 25 MPH 29.0%

19-28

302

## Site Code: Berkshire Street Station ID: West Leg

Latitude: 41.903721 Longitude: -87.788513 Direction: West, WB

9/19/2023		> 15 - 17.5	> 17.5 - 20	> 20 - 22.5	> 22.5 - 25	> 25 - 27.5	> 27.5 - 30	> 30 - 35	> 35 - 40	> 40 - 45	> 45 - 50		
Time	0 - 15 MPH	MPH	MPH	MPH	MPH	MPH	MPH	MPH	MPH	MPH	MPH	> 50 MPH	Total
12:00 AM		0	0	0	0	0	0	0	0	0	0	0	0
1:00		0	1	0	0	0	0	0	0	0	0	0	1
2:00		0	0	1	0	0	0	0	0	0	0	0	1
3:00	0	0	0	0	0	0	0	0	0	0	0	0	0
4:00		0	0	0	0	1	1	1	0	0	0	0	3
5:00		1	0	1	5	1	2	3	0	0	0	0	14
6:00	0	2	2	10	6	4	4	1	0	0	0	0	29
7:00	12	5	4	12	21	14	5	1	0	0	0	0	74
8:00		3	5	8	14	8	1	2	0	0	0	0	53
9:00		2	10	8	8	5	8	0	0	0	0	0	42
10:00	3	2	6	9	5	3	0	0	0	0	0	0	28
11:00	2	2	9	6	10	4	1	1	0	0	0	0	35
12:00 PM	2	3	5	13	6	2	3	0	0	0	0	0	34
1:00	1	3	4	8	5	3	1	2	0	0	0	0	27
2:00	3	3	8	7	10	5	1	1	0	0	0	0	38
3:00	9	3	13	8	10	4	1	1	0	0	0	0	49
4:00	45	8	9	15	21	3	3	0	0	0	0	0	104
5:00	4	1	12	17	14	18	5	0	0	0	0	0	71
6:00	4	1	11	15	10	8	2	1	0	0	0	0	52
7:00	1	1	6	6	7	6	0	1	0	0	0	0	28
8:00	2	1	2	3	3	1	0	1	0	0	0	0	13
9:00	1	2	3	1	2	1	2	0	0	0	0	0	12
10:00	0	0	1	1	2	2	1	1	0	0	0	0	8
11:00		0	0	1	2	2	0	0	0	0	0	0	5
Total	103	43	111	150	161	95	41	17	0	0	0	0	721

### Site Code: Berkshire Street Station ID: West Leg

Latitude: 41.903721 Longitude: -87.788513

Direction: West, WB

9/20/2023		> 15 - 17.5	> 17.5 - 20	> 20 - 22.5	> 22.5 - 25	> 25 - 27.5	> 27.5 - 30	> 30 - 35	> 35 - 40	> 40 - 45	> 45 - 50		
	0 - 15 MPH	MPH	MPH	MPH	MPH	MPH	MPH	MPH	MPH	MPH	MPH	> 50 MPH	Total
12:00 AM		0	0	0	0	1	0	0	0	0	0	0	1
1:00		0	0	0	0	0	0	0	0	0	0	0	0
2:00		0	0	0	0	0	0	0	0	0	0	0	0
3:00		0	0	1	0	0	0	0	1	0	0	0	2
4:00		0	0	1	1	0	0	0	0	0	0	0	3
5:00		2	0	1	3	6	1	2	1	0	0	0	19
6:00		1	3	10	4	7	1	4	0	0	0	0	31
7:00	8	3	5	17	15	10	6	1	0	0	0	0	65
8:00	14	6	12	12	18	4	2	0	0	0	0	0	68
9:00	7	4	8	15	7	4	2	0	1	0	0	0	48
10:00	3	4	4	12	6	2	2	1	0	0	0	0	34
11:00	6	4	7	13	4	2	2	1	0	0	0	0	39
12:00 PM	6	3	10	12	7	7	2	0	0	0	0	0	47
1:00	4	5	11	10	8	2	1	0	0	0	0	0	41
2:00	1	3	8	8	7	8	2	0	0	0	0	0	37
3:00	11	6	6	10	13	5	2	3	1	0	0	0	57
4:00	10	5	14	27	19	16	1	0	0	0	0	0	92
5:00	7	6	6	24	19	9	3	1	0	0	0	0	75
6:00	8	2	14	16	7	7	0	0	0	0	0	0	54
7:00	2	0	5	7	7	4	1	0	0	0	0	0	26
8:00	0	3	0	5	3	1	0	0	0	0	0	0	12
9:00	1	0	0	3	3	2	0	0	1	0	0	0	10
10:00	0	0	0	2	2	0	1	1	0	0	0	0	6
11:00	0	0	1	0	1	0	1	1	0	0	0	0	4
Total	93	57	114	206	154	97	30	15	5	0	0	0	771
Grand Total	196	100	225	356	315	192	71	32	5	0	0	0	1492
Stats			Percentile	15th	50th	85th	95th						
			Speed	16	21	26	28						
		Mean Spe	eed (Average)	21.3									

10 MPH Pace Speed

Number in Pace

Percent in Pace

Number > 25 MPH

Percent > 25 MPH 20.1%

18-27

1071

300

72.0%

## Site Code: Berkshire Street Station ID: West Leg

Latitude: 41.903721 Longitude: -87.788513 Direction: East, EB

9/19/2023		> 15 - 17.5	> 17.5 - 20	> 20 - 22.5	> 22.5 - 25	> 25 - 27.5	> 27.5 - 30	> 30 - 35	> 35 - 40	> 40 - 45	> 45 - 50		
Time	0 - 15 MPH	MPH	MPH	MPH	MPH	MPH	MPH	MPH	MPH	MPH	MPH	> 50 MPH	Total
12:00 AM		0	1	0	0	1	0	0	0	0	0	0	2
1:00		0	0	0	0	0	0	0	0	0	0	0	0
2:00	0	0	0	0	0	0	0	0	0	0	0	0	0
3:00	1	1	0	0	0	0	0	0	0	0	0	0	2
4:00	0	0	0	0	0	0	0	0	0	0	0	0	0
5:00	0	0	0	0	0	0	0	0	0	0	0	0	0
6:00	5	1	0	0	2	0	0	0	0	0	0	0	8
7:00	5	2	3	5	14	8	8	3	0	0	0	0	48
8:00		2	3	8	11	7	4	1	0	0	0	0	43
9:00	1	1	5	2	3	4	2	0	0	0	0	0	18
10:00	1	1	3	2	2	3	0	1	0	0	0	0	13
11:00		0	1	5	4	2	0	3	0	0	0	0	19
12:00 PM	2	0	8	5	8	5	3	2	0	0	0	0	33
1:00		1	0	4	3	1	0	1	0	0	0	0	11
2:00	3	1	1	9	6	6	2	2	0	0	0	0	30
3:00	3	2	7	9	10	8	3	0	0	0	0	0	42
4:00	4	4	8	16	14	3	5	0	0	0	0	0	54
5:00	4	0	3	16	10	6	4	1	0	0	0	0	44
6:00	2	2	6	5	9	2	3	0	0	0	0	0	29
7:00	1	2	3	7	6	1	1	3	0	0	0	0	24
8:00	3	2	2	4	6	0	1	1	0	0	0	0	19
9:00	1	1	0	3	3	0	0	0	0	0	0	0	8
10:00	0	0	0	1	2	0	0	0	0	0	0	0	3
11:00		0	1	1	0	1	0	0	0	0	0	0	5
Total	50	23	55	102	113	58	36	18	0	0	0	0	455

### Site Code: Berkshire Street Station ID: West Leg

Latitude: 41.903721 Longitude: -87.788513

### Direction: East, EB

9/20/2023		> 15 - 17.5	> 17.5 - 20	> 20 - 22.5	> 22.5 - 25	> 25 - 27.5	> 27.5 - 30	> 30 - 35	> 35 - 40	> 40 - 45	> 45 - 50		
	0 - 15 MPH	MPH	MPH	MPH	MPH	MPH	MPH	MPH	MPH	MPH	MPH	> 50 MPH	Total
12:00 AM		0	0	0	0	0	0	0	0	0	0	0	0
1:00		0	0	0	0	0	0	0	0	0	0	0	0
2:00		0	0	0	0	0	0	0	0	0	0	0	0
3:00		0	0	0	0	0	0	0	0	0	0	0	0
4:00		0	0	0	1	0	0	0	0	0	0	0	1
5:00		0	0	0	0	0	0	0	0	0	0	0	1
6:00		0	0	0	4	1	0	1	0	0	0	0	8
7:00		0	1	4	12	15	3	2	0	0	0	0	48
8:00		2	6	7	14	5	4	0	0	0	0	0	45
9:00		2	6	1	6	3	1	1	0	0	0	0	23
10:00		0	6	4	5	3	0	0	0	0	0	0	20
11:00		1	5	3	6	1	0	2	0	0	0	0	20
12:00 PM		2	2	5	4	4	0	2	0	0	0	0	20
1:00		1	8	3	7	2	1	0	0	0	0	0	28
2:00		2	6	5	7	3	2	0	0	0	0	0	27
3:00		2	6	5	13	7	3	2	0	0	0	0	43
4:00		1	5	15	23	13	5	1	0	0	0	0	69
5:00		2	5	26	31	8	4	1	0	0	0	0	80
6:00		3	9	5	15	7	2	0	0	0	0	0	49
7:00		2	9	12	9	0	1	0	0	0	0	0	42
8:00		1	1	4	5	2	4	0	0	0	0	0	24
9:00		0	3	0	2	1	0	1	0	0	0	0	8
10:00	0	0	2	2	0	1	0	0	0	0	0	0	5
11:00	0	0	0	0	0	1	0	0	0	0	0	0	1
Total			80	101	164	77	30	13	0	0	0	0	562
Grand Total		44	135	203	277	135		31	0	0	0	0	1017
Stats			Percentile	15th	50th	85th	95th						
			Speed	16	22	26	29						
		Mean Spe	ed (Average)	22.2									

Mean Speed (Average) 10 MPH Pace Speed

Number in Pace Percent in Pace

72.0% Number > 25 MPH

232 Percent > 25 MPH 22.8%

19-28

736

## Site Code: Fair Oaks Avenue Station ID: South Leg

Latitude: 41.903599 Longitude: -87.788406 Direction: South, SB

9/19/2023	· ·	> 15 - 17.5	> 17.5 - 20	> 20 - 22.5	> 22.5 - 25	> 25 - 27.5	> 27.5 - 30	> 30 - 35	> 35 - 40	> 40 - 45	> 45 - 50		
	0 - 15 MPH	MPH	MPH	MPH	MPH	MPH	MPH	MPH	MPH	MPH	MPH	> 50 MPH	Total
12:00 AM		0	1	0	0	0	0	0	0	0	0	0	1
1:00	0	0	0	0	0	0	0	0	0	0	0	0	0
2:00	0	0	0	0	0	0	0	0	0	0	0	0	0
3:00	0	1	0	0	0	0	0	0	0	0	0	0	1
4:00	0	0	0	0	0	0	0	0	0	0	0	0	0
5:00	1	0	1	1	0	0	0	0	0	0	0	0	3
6:00	1	0	2	2	3	1	2	1	1	1	0	0	14
7:00	9	0	2	4	7	10	9	5	1	0	0	0	47
8:00	2	1	1	3	8	7	6	4	0	0	0	0	32
9:00	0	0	0	4	4	2	2	2	0	0	0	0	14
10:00	0	0	0	2	2	2	2	1	0	0	0	0	9
11:00	1	0	1	3	1	2	1	0	0	0	0	0	9
12:00 PM	0	0	2	4	1	4	2	2	0	0	0	0	15
1:00	0	1	0	5	1	5	0	2	0	0	0	0	14
2:00	0	0	5	1	2	1	2	1	0	0	0	0	12
3:00	4	1	1	1	10	3	4	2	0	0	0	0	26
4:00	8	0	3	3	4	3	3	0	0	0	0	0	24
5:00	1	0	3	6	8	6	3	1	0	0	0	0	28
6:00	0	0	0	5	8	7	4	1	0	0	0	0	25
7:00	0	1	0	2	1	4	0	0	0	0	0	0	8
8:00	0	0	1	0	2	0	0	1	0	0	0	0	4
9:00		0	0	0	2	0	0	0	0	0	0	0	5
10:00		0	0	0	2	0	0	0	0	0	0	0	2
11:00		0	0	0	0	0	0	0	0	0	0	0	0
Total	30	5	23	46	66	57	40	23	2	1	0	0	293

## Site Code: Fair Oaks Avenue Station ID: South Leg

Latitude: 41.903599 Longitude: -87.788406

### Direction: South, SB

9/20/2023		> 15 - 17.5	> 17.5 - 20	> 20 - 22.5	> 22.5 - 25	> 25 - 27.5	> 27.5 - 30	> 30 - 35	> 35 - 40	> 40 - 45	> 45 - 50		
Time	0 - 15 MPH	MPH	MPH	MPH	MPH	MPH	MPH	MPH	MPH	MPH	MPH	> 50 MPH	Total
12:00 AM	0	0	0	0	0	0	0	0	0	0	0	0	0
1:00	0	0	0	0	0	0	0	0	0	0	0	0	0
2:00	0	0	0	0	0	0	0	0	0	0	0	0	0
3:00	0	1	0	0	0	0	0	0	0	0	0	0	1
4:00	2	0	0	0	0	0	1	0	0	0	0	0	3
5:00	3	0	0	0	0	0	0	1	0	0	0	0	4
6:00	5	0	2	0	1	2	2	3	0	0	0	0	15
7:00	3	1	2	2	4	6	5	2	0	0	0	0	25
8:00	14	2	3	4	8	7	5	1	0	1	0	0	45
9:00	12	3	1	2	2	4	1	3	0	0	0	0	28
10:00	4	1	2	1	3	3	0	0	0	0	0	0	14
11:00	3	4	3	3	5	2	1	0	0	0	0	0	21
12:00 PM	1	2	2	1	4	6	2	1	0	0	0	0	19
1:00	1	0	4	3	4	1	2	0	0	0	0	0	15
2:00	3	5	2	3	2	2	4	0	0	0	0	0	21
3:00	1	0	2	1	8	2	1	0	0	0	0	0	15
4:00	11	1	1	4	13	4	4	2	0	0	0	0	40
5:00	5	2	0	9	8	9	1	1	0	0	0	0	35
6:00	0	2	2	3	7	5	7	1	2	0	1	0	30
7:00	2	0	1	2	7	3	0	0	0	0	0	0	15
8:00	0	0	2	2	2	2	1	1	0	0	0	0	10
9:00	0	0	0	1	0	0	0	1	0	0	0	0	2
10:00	1	0	0	0	1	0	0	0	0	0	0	0	2
11:00	0	0	0	0	0	0	0	0	0	0	0	0	0
Total	71	24	29	41	79	58	37	17	2	1	1	0	360
Grand Total	101	29		87	145	115		40	4	2	1	0	653
Stats			Percentile	15th	50th	85th							
			Speed	14	23	28	30						

Mean Speed (Average) 10 MPH Pace Speed

21-30 Number in Pace

22.9

424

65.0%

Percent in Pace

Number > 25 MPH

239 Percent > 25 MPH 36.6%

### Site Code: Fair Oaks Avenue Station ID: South Leg

Latitude: 41.903599 Longitude: -87.788406

|--|

9/19/2023		> 15 - 17.5	> 17.5 - 20	> 20 - 22.5	> 22.5 - 25	> 25 - 27.5	> 27.5 - 30	> 30 - 35	> 35 - 40	> 40 - 45	> 45 - 50		
Time	0 - 15 MPH	MPH	MPH	MPH	MPH	MPH	MPH	MPH	MPH	MPH	MPH	> 50 MPH	Total
12:00 AM	0	0	0	0	0	0	0	0	0	0	0	0	0
1:00		0	1	0	0	0	0	0	0	0	0	0	1
2:00		0	1	0	0	0	0	0	0	0	0	0	1
3:00	0	0	0	0	0	0	0	0	0	0	0	0	0
4:00	0	0	0	0	0	0	0	0	0	0	0	0	0
5:00	3	0	0	0	0	0	0	0	0	0	0	0	3
6:00	1	0	1	1	0	0	0	0	0	0	0	0	3
7:00	1	3	3	1	2	4	1	1	0	0	0	0	16
8:00	1	1	4	1	6	4	1	2	1	0	0	0	21
9:00	0	1	1	3	1	0	0	1	0	0	0	0	7
10:00	1	0	0	0	2	1	1	1	0	0	0	0	6
11:00		0	4	1	1	3	2	1	0	0	0	0	13
12:00 PM	0	1	3	2	3	2	1	0	0	0	0	0	12
1:00	3	0	2	4	7	5	2	0	0	0	0	0	23
2:00	1	3	1	3	3	4	1	3	0	0	0	0	19
3:00	10	0	3	4	9	5	5	4	0	0	0	0	40
4:00	7	2	2	5	5	4	6	3	0	0	0	0	34
5:00	4	0	4	7	9	7	7	1	0	0	0	0	39
6:00	2	4	3	6	5	6	3	2	1	0	0	0	32
7:00	3	1	1	4	2	2	3	0	1	0	0	0	17
8:00	0	2	0	0	3	4	4	1	0	0	0	0	14
9:00	0	1	0	6	2	3	0	0	0	0	0	0	12
10:00	0	2	0	0	1	2	0	0	0	0	0	0	5
11:00	0	0	0	1	0	0	0	0	0	0	0	0	1
Total	38	21	34	49	61	56	37	20	3	0	0	0	319

## Site Code: Fair Oaks Avenue Station ID: South Leg

Latitude: 41.903599 Longitude: -87.788406

9/20/2023		> 15 - 17.5	> 17.5 - 20	> 20 - 22.5	> 22.5 - 25	> 25 - 27.5	> 27.5 - 30	> 30 - 35	> 35 - 40	> 40 - 45	> 45 - 50		
Time	0 - 15 MPH	MPH	MPH	MPH	MPH	MPH	MPH	MPH	MPH	MPH	MPH	> 50 MPH	Total
12:00 AM	0	0	0	0	0	0	0	0	0	0	0	0	0
1:00	0	0	0	0	0	0	0	0	0	0	0	0	0
2:00	0	0	0	0	0	0	0	0	0	0	0	0	0
3:00	0	0	0	0	0	0	0	0	0	0	0	0	0
4:00	0	0	0	0	0	0	0	0	0	0	0	0	0
5:00	2	0	1	0	2	0	1	1	0	0	0	0	7
6:00	1	1	0	1	0	1	0	0	1	0	0	0	5
7:00	2	1	3	1	2	3	2	1	0	0	0	0	15
8:00	2	1	0	1	7	3	1	2	0	0	0	0	17
9:00	1	0	4	1	2	7	2	1	0	0	0	0	18
10:00	1	0	1	2	3	0	3	3	0	0	0	0	13
11:00	2	0	2	4	7	7	1	0	0	0	0	0	23
12:00 PM	6	1	0	1	3	6	3	2	1	0	0	0	23
1:00	2	0	1	0	2	2	2	1	0	0	0	0	10
2:00	4	1	1	4	3	1	3	3	0	1	0	0	21
3:00	6	4	3	1	6	1	4	5	1	0	0	0	31
4:00	10	1	0	1	8	7	3	5	0	0	0	0	35
5:00	7	1	2	4	6	14	3	1	1	0	0	0	39
6:00	1	3	1	6	7	7	7	0	0	0	0	0	32
7:00	2	0	2	2	5	4	4	2	1	0	0	0	22
8:00	0	0	2	0	3	3	2	0	0	0	0	0	10
9:00		0	2	1	1	1	0	1	1	0	0	0	9
10:00		0	0	1	1	0	0	2	0	0	0	0	4
11:00	0	0	0	0	1	1	0	0	0	0	0	0	2
Total	51	14		31	69	68	41	30	6	1	0	0	336
Grand Total	89	35	59	80	130	124	78	50	9	1	0	0	655
Stats			Percentile	15th	50th	85th	95th						
			Speed	15	24	28	31						
		Mean Spe	eed (Average)	23.3									

Mean Speed (Average) 10 MPH Pace Speed

21-30 Number in Pace

Percent in Pace

Number > 25 MPH

Percent > 25 MPH

262 40.0%

410

63.0%

### Village Of Oak Park

### Transportation Commission Agenda Item

Item Title: Racial Equity Assessment for Transportation Commission
Review Date: <u>November 29, 2023</u>
Prepared By: <u>Jill Juliano</u>
Abstract (briefly describe the item being reviewed):
UIC Great Cities Institute is currently undertaking a racial equity needs assessment for the Village of Oak Park. In their work to reach many different groups in the Village, they are especially interested in capturing the input of citizens commissions, boards, and committees and in learning about any of the work you do that is related to racial equity.
They have developed a brief activity for each commission to fill out as a group during your meeting. The activity should take about 15 minutes to complete, and no longer than 25 minutes.
There is a 2 minute video that will be shown prior to the commission working together to fill out the form. The video introduces the work and specific instructions for filling out the form.
Staff has made a PDF copy of the seven question activity form so the commission can review the questions and think about them prior to the meeting. It is on the following pages.
Staff Recommendation(s):
Transportation Commission to complete and submit the form at tonight's meeting.
Supporting Documentation Is Attached

## UIC Great Cities Racial Equity Needs Assessment for the Village of Oak Park: Citizen Board, Commission, and Committee Input

UIC Great Cities Institute is currently undertaking a racial equity needs assessment for the Village of Oak Park. We thank all of the commissions, boards, and committees for taking time on your agenda to support this project. We have created the following activity to be completed as a group; it should take no more than 25 minutes.

Step 1. Please watch this <u>brief 2-minute video</u> (access video by hovering cursor over the word "video") that introduces the needs assessment and its goals, as well as the role of UIC in this project. Please note that once the video pages loads, you will need to click on the Play button to start the video.

Step 2. Please consider as a group and respond to the questions that follow in this form. It is sufficient that one person fills out the form for the group. However, if each member would also like to fill out the form on their own, that is welcome as well.

You may have previously received a PDF worksheet to fill out for this project. At this point, we view this activity and form as replacing that worksheet, as we are interested in respecting your time.

If you have any questions about this activity and how it will be used in this project, please reach out to Thea Crum, Associate Director of Neighborhoods Initiative, at tcrum3@uic.edu.

Sign in to Google to save your progress. Learn more

Please provide name of your commission, board, or committee

Your answer

•

Please describe in brief any work or responsibilities of your commission, board, or committee related to advancing racial equity in Oak Park.
Your answer
If your group has work or responsibilities that advance racial equity, do any of the following guide that work? Please check all that apply.
Use a racial equity lens
Promote working with diversely owned organizations and/or businesses
Promote diversity, equity, and inclusion in internal and external procedures
Foster or organize cultural programs or events
Encourage diverse representation in your commission, board, or committee
Draw on existing frameworks to advance racial equity in government
Other:

What would your group need to further any racial equity work or support your group's responsibilities? Please rank the following selections in order of importance.							
1 (most important)	2	3	4	5 (least important)			
0	0	0	0	0			
0	0	0	0	0			
0	0	0	0	0			
0	0	0	0	0			
0	0	0	0	0			
	ities? Please ra 1 (most	ities? Please rank the follo 1 (most	ities? Please rank the following selection 1 (most 2 3	ities? Please rank the following selections in order 1 (most 2 3 4			

Is there anything else your group needs to further any racial equity work or support your group's responsibilities?

Your answer

How does your group currently communicat stakeholders in Oak Park, such as nonprofit on? Please check all that apply.						
Group-specific communications updates Village communications channels						
<ul> <li>Social media</li> <li>Word of mouth</li> <li>Other:</li> </ul>						
Is there anything else you'd like to share? Your answer						
Submit	Page 1 of 1	Clear form				
Never submit passwords through Google Forms. This content is neither created nor endorsed by Google. <u>Report Abuse</u> - <u>Terms of Service</u> - <u>Privacy Policy</u>						

## Google Forms

:

### Village Of Oak Park

### Transportation Commission Agenda Item

Item Title:	Develop the Draft 2024 Transportation Commission Work Plan (continuation from September 12, 2023 and October 10, 2023 Transportation Commission meetings)				
Review Date	n: November 29, 2023				
Prepared By	: Jill Juliano				
Abstract (briefly describe the item being reviewed):					

At the October 10th meeting, the commissioners discussed various topics for inclusion in their 2024 work plan and asked questions of staff. Ultimately, the item was tabled so staff can provide the requested additional information and so all commissioners can deliberate and vote on which projects should be included in the proposed 2024 Transportation Commission work plan.

In addition to the standard "continue to review parking and traffic issues brought to the Commission by Staff" work plan item, the Commission is expected to carry over the following 2023 work plan items: 1) review the effects of the 2019 Madison Street Road Diet traffic calming project, 2) develop a Vision Zero plan and 3) review of Oak Park Bicycle Plan and Neighborhood Greenways System Study to evaluate and identify next priority for implementation and opportunities for bike lanes.

The Commission asked staff to provide additional information related to parking as well as on an update on the state of backlogged traffic calming petitions. The information is included with this item.

### Staff Recommendation(s):

The Commission should think about and develop a list of what projects they would like to include on their work plan for the coming year.

Supporting Documentation Is Attached

### Memorandum

Date: November 16, 2023

To: The Transportation Commission

From: Jill Juliano, Transportation Engineer\_\_\_\_\_

Re: Background Information – Draft 2024 Transportation Commission Work Plan

At the October 10th meeting, the commission discussed a number of possible topics for the draft 2024 work plan. However, because there were questions regarding the subject of parking that staff could not answer and the fact that only four of six commissioners attended the meeting; the item was tabled until additional information related to parking could be provided and the full commission could deliberate on the proposed 2024 work plan.

In addition to the standard "continue to review parking and traffic issues brought to the Commission by Staff" work plan item, the Commission is expected to carry over the following 2023 work plan items: 1) review the effects of the 2019 Madison Street Road Diet traffic calming project, 2) develop a Vision Zero plan and 3) review of Oak Park Bicycle Plan and Neighborhood Greenways System Study to evaluate and identify next priority for implementation and opportunities for bike lanes.

Based on commissioners' questions from the October 10<sup>th</sup> meeting following parking related documents are provided: Zone and Lot Permit Parking Waitlist, 2023 Parking Permit Fee Schedule, Daytime Parking Restrictions Map as of 7/31/2023, Overnight permit parking map as of 7/25/2023. Additional information will be provided and a representative from Parking Services Division will be at tonight's meeting to answer parking related questions.

The following information is from last month's memo but is still relevant.

Other possible 2024 work plan items are shown in red in the proposed 2024 work plan table. Below is listing of those projects and the reason for possible inclusion in the Commission's draft 2024 work plan.

At recent meetings, certain Village Board members expressed interest to include the following projects in the Transportation Commission's 2024 work plan:

- Update the Oak Park Bike Plan and Neighborhood Greenways System Study Documents.
- Review and Recommend Ridgeland Ave Bike Lanes

At the July 11th meeting, the Commission considered calming measures on Ridgeland Ave. Because certain residents that may be affected by the proposed measures were not notified of the item; the Commission could not make the recommendations. Staff is circling back knowing the Commission is interested in identifying and possibly implementing traffic calming measures on Ridgeland Ave.

### Review Ridgeland Ave from North Ave to Augusta Blvd to Identify Traffic Calming Opportunities

Residents have expressed safety concerns regarding bypass traffic from Harlem Ave and North Ave traveling on residential streets in northwest Oak Park. There were 27 non-agenda public comments on this item at the September 12, 2023 Commission meeting. Because this is an area wide concern, it does not lend itself well to the traffic calming petition process which is more tailored to an individual block or intersection. Therefore, staff believes this is better suited as a work plan item.

• Review Northwest Section of the Village for Opportunities to Mitigate Bypass Traffic from Harlem Ave and North Ave from Using Oak Park Residential Blocks

Staff has provided a table detailing the status on the queue of traffic calming petitions as of May 2022 to the present. May 2022 is notable because in that month, it was asked what was the number of petitions in the queue at that time (26) and that was the month staff started processing the traffic calming petitions again.

The table details the 35 traffic calming petitions in the queue as of or received after May 2022. The grayed out rows are petitions: 1) the Transportation Commission has made recommendations on, 2) have been closed out as the residents have successfully petitioned for speed humps administratively, or 3) closed out for other reasons.

Since May 2022,

- **12 traffic calming petitions** Transportation Commission made recommendations
- 6 traffic calming petitions organizers submitted speed hump petitions under new administrative process. Once the speed hump petitions were certified as valid, traffic calming petitions were removed from the queue.
- 2 traffic calming petitions closed out for other reasons.
- 15 traffic calming petitions in process/yet to be reviewed by the Transportation Commission.

Of the 15 traffic calming petitions yet to be reviewed by the Transportation Commission, four petitions (14, 15, 16 & 17) will be brought before the Commission as one item due to their proximity. Likewise, petitions 18 & 23 will be submitted as another item and petitions 29 & 31 will submitted as a third item to the Transportation Commission.

### 2024 Initiatives and Ongoing Projects

ENABLING LANGUAGE	PROJECT	OUTCOMES	TIME FRAME	COST (if any)
Recommendations	Continue to review the following issues brought before the Commission and make recommendations to the Village Board: • Parking • Traffic • Transportation related items referred by the Board from other Commissions • Various school traffic safety plans	<ul> <li>Improved utilization and efficiency of on- street and off-street parking resources</li> <li>Improved level of safety for pedestrians, bicyclists, and motor vehicles as they move about in the public right-of-way.</li> <li>Improved level of safety for school children walking to and from school</li> </ul>	These are recurring annual projects	from Transportation Commission fund = \$3,400/year for mailing notifications + \$0/year for agenda printing costs + \$6,000/year for traffic consultant studies + \$600/year for staff webinar training
Recommendations	Review the effects of the 2019 Madison Street corridor traffic calming project (carried over from the 2023 work plan)	• Develop traffic calming recommendations for north-south and east-west streets adjacent to Madison Street	Due by ??	
		continued on next page		

TRANSPORTATION COMMISSION

## Draft 2024 Work Plan for Transportation Commission Approved by the Village Board of Trustees on \_\_\_\_\_

ENABLING LANGUAGE	PROJECT	OUTCOMES	TIME FRAME	COST (if any)
Recommendations	Develop a Vision Zero plan (carried over from the 2023 work plan)	• Recommend a Vision Zero plan for consideration by the Village Board of Trustees.	Due by ??	
Recommendations	Review Oak Park Bicycle Plan and Neighborhood Greenways System Study to evaluate and identify next priority for implementation and opportunities for bike lanes		Due by ??	
Recommendations	Update the Oak Park Bike Plan and Neighborhood Greenways System Study Documents			
Recommendations	Review and recommend Ridgeland Ave Bike Lanes			
		continued on next page		

TRANSPORTATION COMMISSION

2

# Draft 2024 Work Plan for Transportation Commission Approved by the Village Board of Trustees on \_\_\_\_\_

ENABLING LANGUAGE	PROJECT	OUTCOMES	TIME FRAME	COST (if any)
Recommendations	Review Ridgeland Ave from North Ave to Augusta Blvd to Identify Traffic Calming Opportunities			
Recommendations	Review Northwest Section of the Village for Opportunities to Mitigate Bypass Traffic from Harlem Ave and North Ave from Using Residential Blocks			

## Draft 2024 Work Plan for Transportation Commission

Approved by the Village Board of Trustees on \_\_\_\_\_

#### 2023 Completed Initiatives as of August 2023 (no meetings held in January or May)

ENABLING LANGUAGE	PROJECT	OUTCOMES	
Recommendations	March – Petitions to install traffic calming devices at the intersections of Euclid Ave & Fillmore St and Wesley Ave & Fillmore St	The Transportation Commission recommended: 1) installation of high visibility markings on all approaches of both intersections, 2) bump outs at both intersections, 3) speed bumps on the 1150 blocks of South Euclid and Wesley Aves, 4) signs prohibiting parking within 20 ft of a crosswalk & 30 ft of a STOP sign, 5) 20 MPH park zone speed limit, and 6) all-way STOP signs at both intersections.	
		Village Board of Trustees approved this item at its April 24, 2023 meeting.	
Recommendations	March – Recommendations for processes to develop the Vision Zero plan; and elements that should	The Transportation Commission recommended fifteen (15) processed and elements to be included in the Vision Zero plan.	
	be included in the plan	The item was discussed over three meetings (1 in 2022 and 2 in 2023).	
		Village Board of Trustees approved this item at its March 20, 2023 meeting.	
Recommendations	April – Petition to install a traffic calming device on the 200 block of North Lombard Ave	The Transportation Commission recommended: 1) paint & posts temporary bump outs on the south leg and west leg of the Erie St & Lombard Ave intersection, and 2) use of temporary speed radar signs as available on the 200 block of Lombard Ave.	
		The item was discussed over two meetings.	
		Village Board of Trustees approved this item at its June 5, 2023 meeting.	
Recommendations	April – Petition to install a traffic calming device at the intersection of East Ave & Greenfield St.	The Transportation Commission recommended: 1) upgrade from 2-way to all-way STOP signs at the intersection, 2) upgrade the crosswalk markings on the south leg from regular to high visibility pavement markings, 3) deploy portable speed radar signs at the	

TRANSPORTATION COMMISSION

# Draft 2024 Work Plan for Transportation Commission Approved by the Village Board of Trustees on \_\_\_\_\_

		intersection, and 4) install paint & posts temporary
		bump outs on the south leg of the intersection.
		Village Board of Trustees approved this item at its June 5, 2023 meeting.
Recommendations	June – Petition to install traffic calming device at the intersection of Clarence Ave & Adams St.	The Transportation Commission recommended: 1) install high visibility crosswalk markings on the east & west legs of Adams St, 2) install speed limit signs on Adams St, 3) move existing NO PARKING HERE TO CORNER signs to be consistent with Illinois Vehicle Code, 4) deploy temporary radar speed feedback signs, and 5) targeted police enforcement intermittently based on traffic study results.
		Village Board of Trustees approved this item at its September 5, 2023 meeting.
Recommendations	July – Petitions to install traffic calming devices on the 400 block of Berkshire St and the 400 block of Greenfield St	The Transportation Commission recommended: 400 block of Berkshire St - 1) install a parking lane line pavement marking eight feet from the curb on the south side of Berkshire between Elmwood Ave & Ridgeland Ave, 2) install a paint & posts temporary neckdown lining up with the sidewalk leading into Taylor Park; 400 block of Greenfield St – 1) install a paint and posts temporary neckdown on Greenfield St at a location as determined by staff. [Location is Greenfield St just east of Rossell Ave.]
		Village Board of Trustees is anticipated to review and act on this item at its September 18, 2023 meeting.
Recommendations	July – Petition to add on-street overnight permit parking from 10 PM to 6 AM on the 100 block of North Elmwood Avenue (from Lake Street to the East Alley)	The Transportation Commission recommended establishing on-street overnight permit parking from 10PM to 6AM to the east side of the 100 block of North Elmwood Avenue (from Lake Stret to the east alley) between the addresses 126-132 North Elmwood Avenue. [This would establish a total of hour (4) on- street overnight permit parking spaces.]
		Village Board of Trustees approved this item at its September 5, 2023 meeting.

## Draft 2024 Work Plan for Transportation Commission

Approved by the Village Board of Trustees on \_\_\_\_\_

#### Instructions for completing Work Plan

Please follow these instructions to complete your work plan:

Chart One: 2024 Initiatives & On-Going Projects

**Column 1**: Provide enabling language for your commission by topic. Use exact references only.

Column 2: List your 2024 Initiatives/projects you propose to the Village Board.

**Column 3**: Indicate what outcomes your project will produce.

**Column 4**: Indicate the proposed time frame for this project, including one which may be multi-year.

**Column 5**: If required for your project, indicate your proposed budget for this project.

Chart Two: 2023 Accomplishments

**Column 1**: Provide enabling language for your commission by topic. Use exact references only.

Column 2: List your 2023 Accomplishments

Column 3: Indicate what outcomes you achieved

Permit Parking Waitlist for Zones or Lots					
Zone or Lot	Capacity	Active	Waitlist		
Lot 25S: 24 Hour	6	10	9		
Lot 30: 24 Hour	21	21	1		
Lot 70: 24 Hour	11	11	6		
Lot 103: 24 Hour	16	16	2		
Lot SB2: Night	10	10	1		
Lot 34: Day	9	9	1		
Lot 91: Night	5	5	1		
Lot 25F: 24 Hour	12	12	2		
Lot SB2: 24 Hour	9	9	1		
Lot 68: 24 Hour	15	15	12		
Zone Y2: Night	220	191	3		
Zone Y7: Night	190	176	1		
Lot 104: 24 Hour	5	5	11		
Lot 34: Night	8	8	2		
Lot 48W: 24 Hour	8	8	14		
Lot 46D: 24 Hours	18	17	33		
Lot 111: 24 Hour	5	5	4		
Lot 46E: 24 Hour	19	19	51		
Lot 39: 24 Hour	10	10	3		
Lot 65: 24 Hour	28	28	1		
Lot 55: 24 Hour	16	16	2		
Lot NB10: 24 Hour	34	34	3		
Lot 25P: 24 Hour	17	17	4		
Lot SB9: 24 Hour	4	4	4		
Lot 25I: 24 Hour	18	18	1		
Lot 45: Night	9	9	1		
Lot 48E: Night	4	4	1		



# 2023 Parking Permit Fee Schedule

The Village of Oak Park 123 Madison St. Oak Park, IL 60302-4272 708.358.7275 parking@oak-park.us www.oak-park.us/parking

. . .

#### GARAGES IN HIGH DEMAND AREAS (2, 18 & 32)

Per guarter	Renewal Dates	S		
Day Permit \$237*	(\$262 effective Q2, 2023)	1st Quarter	01/01 - 03/31	
Night Permit \$187*	(\$212 effective Q2, 2023)	2nd Quarter	04/01-06/30	
24-hour Permit \$267*	(\$292 effective Q2, 2023)	3rd Quarter	07/01-09/30	
		4th Quarter	10/01 - 12/31	

30-day Use Card \$157 \*

#### GARAGES OUTSIDE OF HIGH DEMAND AREAS (19) Resident (per quarter) Non-resident (per quarter) **Renewal Dates Day Permit** \$197\* Day Permit \$247\* 1st Quarter 01/01 - 03/31 Night Permit \$162 Night Permit \$202\* 2nd Quarter 04/01-06/30 24-hour Permit \$232\* 24-hour Permit \$292\* 3rd Ouarter 07/01-09/30 4th Quarter 10/01 - 12/31

#### LOTS IN HIGH DEMAND AREAS (55, SB10)

Resident (per quarter)	Non-resident (per quarter)	Renewal Dates
Day Permit \$227*	Day Permit \$282*	1st Quarter 01/01 - 03/31
Night Permit \$177	Night Permit \$197*	2nd Quarter 04/01 - 06/30
24-Hour Permit \$257*	24-hour Permit \$332*	3rd Quarter 07/01 - 09/30
		4th Quarter 10/01 - 12/31

LOTS OUTSIDE OF HIGH DEMAND AREAS (1, 7, 11, 15, 22, 24, 25A, 25F, 25I, 25P, 25S, 29, 30, 31, 33, 36, 37, 39, 45, 46, 47, 48E, 48W, 50N, 51N, 51S, 53, 54, 62E, 62W, 67, 68, 70, 72, 73, 74, 79, 81, 82, 83, 85, 86, 87, 90, 91, 92, 94, 97, 98, 99, 100, 101, 102, 103, 104, 107, 109, 110, 111, 114, 120)

Resident (per o	guarter)	Non-resident (p	per quarter)	Renewal Dates	
Day Permit	\$187*	Day Permit	\$237*	1st Quarter	01/01 - 03/31
Night Permit	\$152	Night Permit	\$192*	2nd Quarter	04/01 - 06/30
24-hour Permi	t \$222*	24-hour Permit	\$282*	3rd Quarter	07/01 - 09/30
				4th Quarter	10/01 - 12/31

#### COMMUTER LOTS (34, 35, 61, 64, 65, 66, 66N, NB10, SB1, SB2, SB3, SB4, SB5, SB6, SB6E, SB7, SB8, SB9)

Resident (per quarter)	Non-resident (per quarter)	Renewal Dates
Day Permit \$217*	Day Permit \$272*	1st Quarter 01/01 - 03/31
Night Permit \$152	Night Permit \$192*	2nd Quarter 04/01 - 06/30
24-hour Permit \$227*	24-hour Permit \$287*	3rd Quarter 07/01 - 09/30
		4th Quarter 10/01 - 12/31

#### **ON-STREET ZONES (NIGHT PARKING ONLY)**

		Renewal Date	S
High Demand Zones (Y1, Y2, Y3, Y4, Y5, Y6, Y7, Y8, Y9, Z3, Z6, Z7, Z	9) = \$137	1st Quarter	02/01 - 04/30
Medium Demand Zones (Z1, Z4, Z5)	= \$127	2nd Quarter	05/01 - 07/31
Low Demand Zones (Z2)	= \$117	3rd Quarter	08/01 - 10/31
		4th Quarter	11/01 - 1/31

#### **ON-STREET RESIDENTIAL DAYTIME PARKING**

Permit Price Per Year = \$74	Renewal Da	tes
Visitor passes (book of 20, only available in certain areas) = \$5 per book	Annually	07/01 - 06/30


#### **ON-STREET BUSINESS DAYTIME PARKING**

Permit Price Per Year = \$124 For business permits in limited areas **Renewal Dates** Annually

07/01-06/30

Replacement for quarterly permits = \$5

\*Permit subject to a 9 percent Cook County parking tax Item 6a Page 11

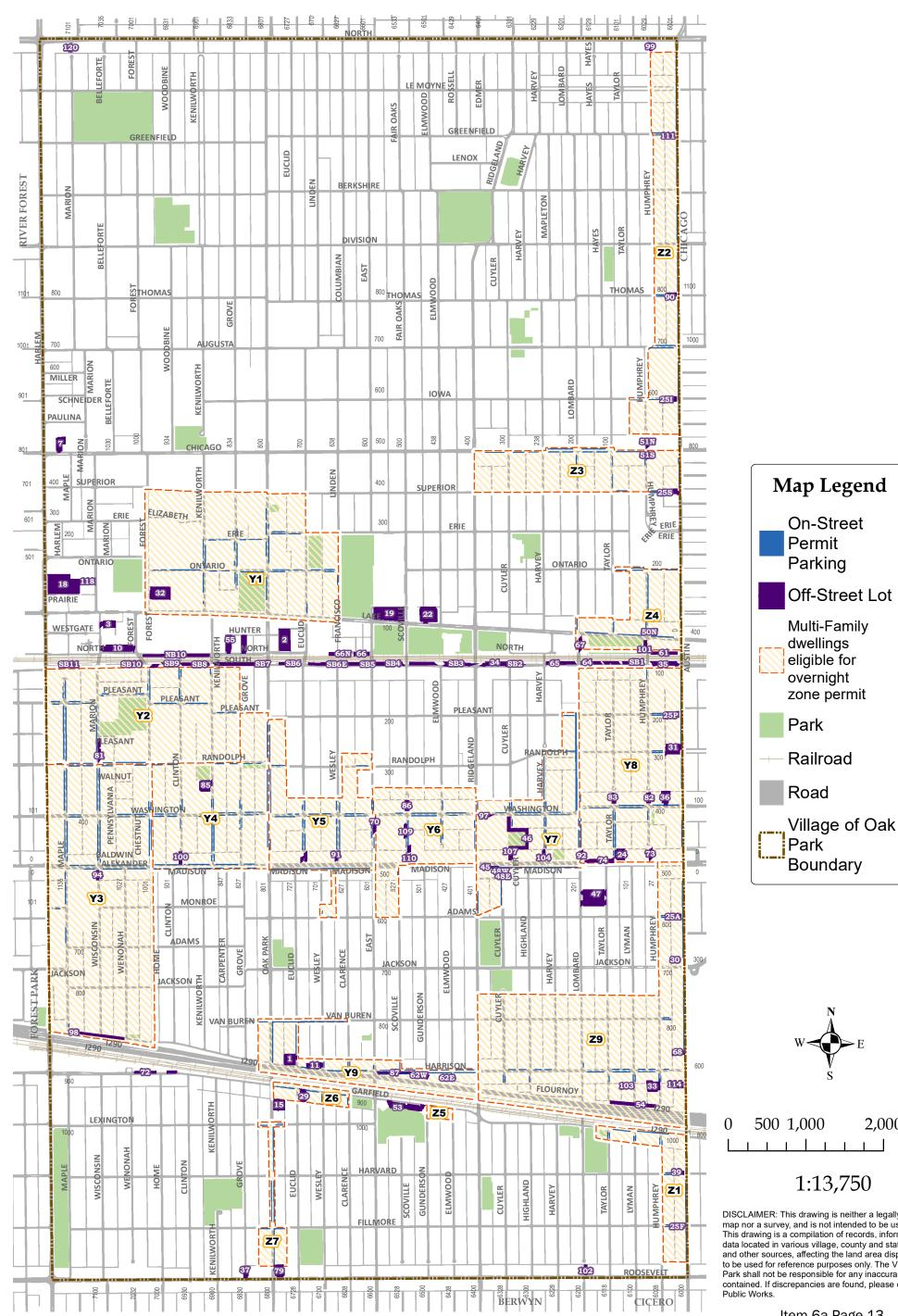


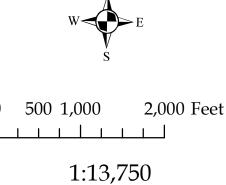
Item 6a Page 12



Village of Oak Park **Parking Map** 

Last updated: 7/25/2023





DISCLAIMER: This drawing is neither a legally recorded map nor a survey, and is not intended to be used as such. This drawing is a compilation of records, information and data located in various village, county and state offices, and other sources, affecting the land area displayed and is to be used for reference purposes only. The Village of Oak Park shall not be responsible for any inaccuracies herein contained. If discrepancies are found, please contact

Item 6a Page 13

# Parking Information Guide

LOT #	LOCATION	METERS	24- HOUR	DAY	NIGHT
1	Euclid N. of Harrison	$\checkmark$	$\checkmark$		$\checkmark$
2	North Blvd E. of Oak Park Ave	$\checkmark$	$\checkmark$	$\checkmark$	$\checkmark$
3	Marion S. of Lake	✓			
7	Chicago E. of Harlem	✓			$\checkmark$
10	North Blvd W. of Forest	$\checkmark$			
11	Wesley N. of Harrison				<u>√</u>
15	Oak Park S. of Garfield	<u>√</u>	<u> </u>		<u> </u>
18	Marion/Lake&Harlem/Ontario-Garage	<u> </u>	✓	$\checkmark$	<u> </u>
19	OPRF High School-Garage	✓			
22	Lake W. of Elmwood				<b>√</b>
24	Taylor N. of Madison	v	<u>√</u>		
25A	Adams W. of Austin		• •		
25F	Filmore W. of Austin		$\overline{\checkmark}$		
251	Iowa W. of Austin		<u>↓</u>		
25P	Pleasant W. of Austin		<u>↓</u>		
25S	Superior W. of Austin		 ✓		
29	Garfield E. of Euclid Austin N. of Jackson		<u>▼</u>		
<u>30</u> 31	Austin N. of Randolph				
32	Lake E. of Forest	✓	·	$\checkmark$	
32	Humphrey S. of Harrison	•		•	
33	South Blvd E. Of Ridgeland		· ·	~	$\checkmark$
34	South Blvd W. of Austin	$\checkmark$	· ✓		
36	Washington W. of Austin		· ✓		
37	Grove N. of Roosevelt		✓		
39	Harvard W. of Austin		$\checkmark$		
45	Madison W. of Cuyler				$\checkmark$
46	Cuyler S. of Washington		$\checkmark$		$\checkmark$
47	Lombard S. of Madison				✓
48E	Cuyler S. of Madison				$\checkmark$
	Cuyler S. of Madison		$\checkmark$		
50N	Humphrey N. of Lake	$\checkmark$			$\checkmark$
51N	Humphrey N. of Chicago	$\checkmark$			$\checkmark$
51S	Humphrey S. of Chicago	$\checkmark$			$\checkmark$
53	Garfield E. of East		$\checkmark$		
54	Flournoy E. of Taylor		$\checkmark$		
55	North Blvd E. of Kenilworth		$\checkmark$	$\checkmark$	
61	North Blvd W. of Austin		$\checkmark$	$\checkmark$	
62E	Harrison W. of Elmwood				$\checkmark$
62W	Harrison W. of Gunderson				$\checkmark$
64	South Blvd W. of Taylor		<b>√</b>		
65	South Blvd & Lombard		<b>√</b>		
66	North Blvd, East to Bishop	· ·	<b>√</b>	$\checkmark$	$\checkmark$
66N	North Blvd, Bishop to Euclid	$\checkmark$	$\checkmark$		
67	Lombard S. of Lake				$\checkmark$
<mark>68</mark>	Austin N. of Harrison		<u>√</u>		
70	East Ave. S. of Washington		$\checkmark$		
72	Garfield W. of Clinton	,	,		<u> </u>
73	Humphrey N. of Madison	$\checkmark$	$\checkmark$		<u>√</u>
74	Madison E. of Lombard				<u>√</u>
79	Roosevelt W. of Euclid				<u>√</u>
81	Marion N. of Randolph				<u>√</u>
82	Humphrey N. of Washington				<u> </u>
83	Taylor N. of Washington				<b>√</b>
85	Gwendolyn Brooks School				<u>√</u>
86	Scoville N. of Washington				<u>√</u>
87	Harrison E. of East				✓
90	Thomas W. of Austin		$\checkmark$		

LOT #	LOCATION	METERS	24- HOUR	DAY	NIGHT
91	Wesley N. of Madison				✓
92	Lombard N. of Madison	$\checkmark$			$\checkmark$
94	Wisconsin S. of Madison	$\checkmark$			$\checkmark$
97	Washington E. of Ridgeland				$\checkmark$
98	Harrison E. of Maple		$\checkmark$		
99	Humphrey S. of North Ave.	✓	$\checkmark$		$\checkmark$
100	Clinton N. of Madison				$\checkmark$
102	Lombard N. of Roosevelt	$\checkmark$			$\checkmark$
103	Lyman S. of Harrison		$\checkmark$		
104	Harvey N. of Madison		$\checkmark$		$\checkmark$
107	Cuyler N. of Madison				$\checkmark$
109	Scoville S. of Washington		$\checkmark$		
110	Scoville N. of Madison		$\checkmark$		
111	Greenfield at Austin		$\checkmark$		
114	Austin S. of Harrison		$\checkmark$		$\checkmark$
118	Austin S. of Harrison	$\checkmark$			
120	Austin S. of Harrison		$\checkmark$		
SB01	South Blv. W. of Humphrey		$\checkmark$	$\checkmark$	$\checkmark$
SB02	South Blv. W. of Harvey	$\checkmark$	$\checkmark$	$\checkmark$	$\checkmark$
SB03	South Blv. W. of Ridgeland	$\checkmark$			$\checkmark$
SB04	South Blv. Elmwood to East		$\checkmark$		$\checkmark$
SB05	South Blv. Euclid to Wesley		$\checkmark$		$\checkmark$
SB06	South Blv. Euclid to Oak Park	3 HR Limit	$\checkmark$		$\checkmark$
SB6E	South Blv. Euclid to Oak Park	$\checkmark$			$\checkmark$
SB07	S. Blv. Oak Park to Kenilwrth	$\checkmark$	$\checkmark$	$\checkmark$	$\checkmark$
SB08	S. Blv. W. Kenilworth to Clinton		$\checkmark$		$\checkmark$
SB09	South Blv. Clinton to Home	$\checkmark$	$\checkmark$		$\checkmark$
SB10	South Blv. Clinton to Home	$\checkmark$		$\checkmark$	
SB11	South Blv. Clinton to Home	$\checkmark$			
NB10	North Blv. (Forest to Grove)	$\checkmark$	$\checkmark$	$\checkmark$	
	· · · · ·				

Item 6a Page 14

		Status of Traffic Calming Petitions									
	Date TC Petition Received	Item Petitioned For	Petition Certified	Data Collection	Transportation Commission Meeting(s)	Village Board Meeting					
1	10/1/2018	Traffic Calming on 500 block of S Harvey Ave	Х	6/8/21 10/27/21	7/12/2022 9/13/2022	11/21/2022	Item delayed due to Mac pandemic. Pinch point i				
2	10/8/2018	Traffic Calming at Washington/Grove	-			Closed out	Residents cannot petition included in post-Madisor				
3	10/17/2018	Traffic Calming on 1150 block of Home Ave	Х	5/2/19 12/5/19	5/30/2019 1/27/2020	Closed out	Speed hump petition sub 12/27/2022. Speed hu project. Traffic calming p				
4	7/30/2019	Traffic Calming on the 1150 block of Lyman Ave	X			Closed out	Speed hump petition sub Speed hump installation calming petition was rem				
5	8/21/2019	Traffic Calming on the 1150 block of Clinton Ave	Х	12/5/19	1/27/2020	Closed out	Speed hump petition sub Speed hump installation calming petition was rem				
6	8/27/2019	Traffic Calming at Fillmore/Euclid	X	11/10/22	3/14/2023	4/24/2023	STOP signs, Park Zone Sp Bump outs and speed hu project.				
7	8/27/2019	Traffic Calming at Wesley/Fillmore	X	11/10/22	3/14/2023	4/24/2023	STOP signs, Park Zone Sp Bump outs and speed hu project.				
8	9/9/2019	Traffic Calming on the 200 block of N Lombard Ave	X	11/9/22 12/13/22	3/14/2023 4/11/2023	6/5/2023	Install paint & post bump Lombard Ave intersection speed radar signs as ava				
9	10/4/2019	Traffic Calming on the 300 block of S Euclid Ave	-			Closed out	Traffic calming request n Madison St as part of Pet				
10	11/26/2019	Traffic Calming at East/Greenfield	x	12/13/23	4/11/2023	6/5/2023	Upgrade from 2-way to a Constructing permanent crosswalk on southern le done as part of the 2023 as available.				
11	7/29/2020	Traffic Calming at Clarence/Adams	x	10/19/22 10/20/22	6/13/2023	9/5/2023	High visibility crosswalk speed limit signs installe completed in 2023. Dep targeted police enforcem				
12	9/8/2020	Traffic Calming on the 1100 block of Home Ave	x	11/9/22 12/13/22	9/12/2023	Anticipated 10/16/2023	Transportation Commiss 26 foot long bump outs				
13	9/29/2020	Traffic Calming on the 400 block of Berkshire St	x	11/9/22	7/11/2023	9/18/2023	Village Board approved ir street and install paint ar Taylor Park picnic park.				
14	10/6/2020	Traffic Calming at Berkshire/Humphrey	х	9/11/23 10/4/23			Waiting to be processed meeting.				

### Comments and Disposition of Item

adison St Road Diet construction and then the Covid

on for traffic calming on non-residential roads. Request on St Road Diet traffic study/calming project.

ubmitted on 12/21/2022. Petition certified on

nump installation to be part of the 2023 resurfacing g petition was removed from queue.

ubmitted on 4/4/2023. Petition certified on 4/6/2023. on to be part of the 2023 resurfacing project. Traffic emoved from queue.

ubmitted on 1/19/2023. Petition certified on 1/20/2023. on to be part of the 2023 resurfacing project. Traffic emoved from queue.

Speed Limit signs, pavement markings installed in 2023. hump installation to be part of the 2023 resurfacing

Speed Limit signs, pavement markings installed in 2023. hump installation to be part of the 2023 resurfacing

mpouts on southern & western legs of the Erie St & ion as part of the 2023 resurfacing project. Deploy portable vailable.

no longer valid due to construction of cul-de-sac north of Pete's Fresh Market development.

all-way STOP signs at intersection in June 2023. In the bumpouts on southern leg of intersection and upgrade leg from regular to high visibility pavement markings to be 23 resurfacing project. Deploy portable speed radar signs

k markings installed on east & west legs of Adams St, lled, and move No Parking Here to Corner signs. all

eploy portable speed radar signs as available and have ment based on traffic study results.

ssion recommended to install paint and post chicane of two s near midpoint of the block.

installation of parking lane pavement marking south side of and post neckdown lining up with the sidewalk leading to . Installation to be part of the 2023 resurfacing project.

d & analyzed then in queue for Transportation Commission

		Status of Traffic Calming Petitions								
	Date TC Petition Received	Item Petitioned For	Petition Certified	Data Collection	Transportation Commission Meeting(s)	Village Board Meeting	C			
15	10/6/2020	Traffic Calming on the 900 block of N Humphrey Ave	x	9/11/23 10/4/23			Waiting to be processed a meeting.			
16	1/29/2021	Traffic Calming at Greenfield/Humphrey	See comments	9/11/23 10/4/23			Petition does not have su			
17	1/29/2021	Traffic Calming on the 1000 block of N Humphrey Ave	х	9/11/23 10/4/23			Waiting to be processed a meeting.			
18	4/15/2021	Traffic Calming on the 800 block of N Taylor Ave	Х	TBD			Data collection delayed of late November or next ye			
19	4/19/2021	Traffic Calming at Berkshire/Fair Oaks	Х	9/18/23	11/29/2023	TBD	Petition is being reviewed			
20	5/2/2021	Trafffic Calming on the 1100 block of S Grove Ave	x	5/16/23 7/18/23	10/10/2023	TBD	Transportation Commiss additional traffic data in review and recommenda			
21	5/3/2021	Traffic Calming on the 1150 block of S Cuyler Ave	x			Closed out	Speed hump petition sub signatures. Additional sig hump installation to be p petition was removed from			
22	6/7/2021	Traffic Calming on the 400 block of Greenfield St	x	11/9/22	7/11/2023	9/18/2023	Village Board approved ir at a location as determin Installation to be part of			
23	9/20/2021	Traffic Calming on the 700 & 800 blocks of N Lombard Ave	See comments	TBD			Petition for 700 block of Petition for 800 block of additional signatures from collection delayed due to November or next year.			
24	9/21/2021	Traffic Calming on the 900 block of Home Ave	х	5/16/23			Waiting to be processed a meeting.			
25	10/5/2021	Traffic Calming on the 600 block of Gunderson Ave	х	5/16/23			Waiting to be processed a meeting.			
26	3/2/2022	Traffic Calming on the 500 & 600 blocks of N Taylor Ave	Х	5/24/22	6/14/2022	8/1/2022	Per Village Board, this pe Pinch point & temporary			
27	6/27/2022	Traffic Calming at Home/Jackson	х	11/1/22			Waiting to be processed a meeting.			
28	7/7/2022	Traffic Calming on the 500 & 600 blocks of S Grove Ave (at Grove/Adams)	Х	11/1/22			Waiting to be processed a meeting.			
29	8/31/2022	Traffic Calming on the 1100 block of S Humphrey Ave	х	10/11/23			Waiting to be processed a meeting.			
30	8/31/2022	Traffic Calming on the 1150 block of S Humphrey Ave	x			Closed out	Speed hump petition sub Speed hump installation calming petition was rem			
31	9/22/2022	Traffic Calming on the 1000 block of S Humphrey Ave	Х	10/11/23			Waiting to be processed a meeting.			

### Comments and Disposition of Item

d & analyzed then in queue for Transportation Commission

sufficient signatures. Awaiting additional signatures.

d & analyzed then in queue for Transportation Commission

d due to construction. Data anticipated to be collected in year.

ed by the Transportation Commission at tonight's meeting.

ssion made recommendations including to collect in the alley and bring back to the Commission for further dations.

ubmitted on 4/3/2023. Petition needed additional signatures provided. Petition certified on 8/8/2023. Speed e part of the 2023 resurfacing project. Traffic calming rom queue.

installation of a paint and post neckdown on Greenfield St ined by staff (Greenfield St just east of Rossell Ave). of the 2023 resurfacing project.

of N Lombard Ave has sufficient signatures, certified as valid. of N Lombard does not have sufficient signatures, requested rom organizers. Awaiting additional signatures. Data to construction. Anticipated to be collected in late

.

d and analyzed then in queue for Transportation Commission

d and analyzed then in queue for Transportation Commission

petition is to be prioritized before queue of TC petitions. ry rumble strips approved, installed in 2022.

d and analyzed then in queue for Transportation Commission

d and analyzed then in queue for Transportation Commission

d and analyzed then in queue for Transportation Commission

ubmitted on 4/3/2023. Petition certified on 4/5/2023. on to be part of the 2023 resurfacing project. Traffic emoved from queue.

d and analyzed then in queue for Transportation Commission

#### Status of Traffic Calming Petitions Transportation Date TC Petition Petition Village Board Data Commission Collection Received Certified Meeting **Item Petitioned For** Meeting(s) 32 3/17/2023 Traffic Calming on the 1150 block of Clarence Ave Х Closed out -----calming petition was removed from queue. 7/10/2023 Traffic Calming on the 500 block of S Humphrey Ave TBD Х In queue waiting for data collection. 33 34 11/14/2023 Traffic Calming at Harvey/Superior 11/14/2023 35 Traffic Calming at Grove/Thomas

### Comments and Disposition of Item

Speed hump petition submitted on 7/16/2023. Petition certified on 7/19/2023. Speed hump installation to be part of the 2023 resurfacing project. Traffic

Petition received, yet to start verifying signatures.

Petition received, yet to start verifying signatures.